Rezoning Application

Colby Rezoning and Subdivision

15635 Pecos Street

Contents:

Application Checklist	<u>2</u>
Development Application Form	<u>.</u> 5
Written Explanation of the Project	7
Site Plan Showing Proposed Development	
Neighborhood Meeting Summary	<u>9</u>
Comments from Neighbors	11
Proof of Ownership	20
Proof of Water	21
Proof of Sewer	22
Legal Description	24
	25

Community & Economic **Development Department** www.adcogov.org



4430 South Adams County Parkway 1st Floor, Suite W2000 Brighton, CO 80601-8204 PHONE 720.523.6800 FAX 720.523.6998

REZONING (Zoning Map Amendment)

Application submittals must include all documents on this checklist as well as this page. Please use the reference guide (pg. 2) included in this packet for more information on each submittal item.

All applications shall be submitted electronically to epermitcenter@adcogov.org. If the submittal is too large to email as an attachment, the application may be sent as an unlocked OneDrive link. Alternatively, the application may be delivered on a flash drive to the One-Stop Customer Service Center. All documents should be combined in a single PDF. Once a complete application has been received, fees will be invoiced and payable online at https://permits.adcogov.org/CitizenAccess/.

✓	1. Development Application	Form (pg. 4)	
	2. Application Fees (see table	e)	
√	3. Written Explanation of the	e Project	
\checkmark	4. Site Plan Showing Propose	ed Development, including:	
	a. Proposed Building Ib. Parking Areasc. Site Accessd. Landscape Areas	Envelope	
	5. Trip Generation Letter		
] 6. Preliminary Drainage Ana	lysis	
\checkmark	7. Neighborhood Meeting St	ummary	
\checkmark	8. Proof of Ownership (warra	anty deed or title policy)	
\checkmark	9. Proof of Water and Sewer	Services	
√	10. Legal Description		
\checkmark	11. Certificate of Taxes Paid		
	12.Certificate of Notice to M	lineral Estate Owners/and Lessees	(pg. 6)
	13.Certificate of Surface Dev		
Ī	Applications Fees	Amount	Due
	Application	\$1,600	After complete application

Applications Fees	Amount	Due
Application	\$1,600	After complete application received
		•

Rezoning Guide to Development Application Submittal

All development application submittals shall comprise of one (1) electronic copy (emailed or delivered on a USB). **Application submittals that do not conform to these guidelines shall not be accepted.**

3. Written Explanation of the Project:

• A clear and concise, yet thorough, description of the proposal. Please include, if applicable, timeframe, purpose of project, and improvements that will be made to the site

4. Site Plan Showing Proposed Development:

- A detailed drawing of existing and proposed improvements
- Including:
 - o Streets, roads, and intersections
 - Driveways, access points, and parking areas
 - Existing and proposed structures, wells, and septic systems,
 - Easements, utility lines, and no build or hazardous areas
 - Scale, north arrow, and date of preparation
- An Improvement Location Certificate or Survey <u>may be required</u> during the official review

5. Trip Generation Letter:

 Shall be determined based upon the methodologies of the most current, Institute of Transportation Engineers (ITE) Trip Generation Manual for the weekday AM peak hour and weekday PM peak hour

6. Preliminary Drainage Analysis:

 A general narrative discussing the pertinent drainage characteristics and problems, and proposed drainage characteristics if the subdivision is approved

7. Neighborhood Meeting Summary:

- Please refer to Section 2-01-02 of the Adams County Development Standards and Regulations for the specific requirements regarding time, location, and notice
- A written summary shall be prepared including the materials submittal presented at the meeting, any issues identified at the meeting, and how those issues have been addressed

8. Proof of Ownership:

- A deed may be found in the Office of the Clerk and Recorder
- A title commitment is prepared by a professional title company

9. Proof of Water:

- Public utilities-A written statement from the appropriate water district indicating that they will provide service to the property OR a copy of a current bill from the service provider
- Private utilities- Well permit(s) information can be obtained from the Colorado State Division of Water Resources at (303) 866-3587

Proof of Sewer:

- Public utilities-A written statement from the appropriate sanitation district indicating that they will provide service to the property **OR** a copy of a current bill from the service provider
- Private utilities-A written statement from Adams County Health indicating the viability of obtaining Onsite Wastewater Treatment Systems

10. Legal Description:

- Geographical description used to locate and identify a property
- Visit http://gisapp.adcogov.org/quicksearch/ to find the legal description for your property

11. Certificate of Taxes Paid:

- All taxes on the subject property must be paid in full. Please contact the Adams County Treasurer's Office
- Or http://adcogov.org/index.aspx?NID=812

12. and 13. Certificate of Notice to Mineral Estate Owners/ Certificate of Surface Development:

- The State of Colorado requires notification to mineral rights owners of applications for surface development (i.e. zoning, plats, etc.)
- Mineral or Surface right owners may be found in the title commitment for the subject property
- You may also search the Office of the Clerk and Recorder for any recorded deeds, easements, or other documents.

Community & Economic Development Department www.adcogov.org



4430 South Adams County Parkway 1st Floor, Suite W2000 Brighton, CO 80601-8204 PHONE 720.523.6800 FAX 720.523.6998

Application Type	ə:			
Sub	ceptual Review Preliminary PUI division, Preliminary Final PUD division, Final X Rezone Correction/ Vacation Special Use	D Tempora Variance Condition Other:	e onal Use	
PROJECT NAME	Colby Rezoning and Subdivision			
APPLICANT				
Name(s):	Ryan and Jacqueline Colby	Phone #:	303-518-9803	
Address:	15635 Pecos St.			
City, State, Zip:	Broomfield, CO 80023			
2nd Phone #:	303-204-0801	Email:	rscolby@gmail.com; jacquie.t.colby@gmail.com	
OWNER				
Name(s):	Ryan and Jacqueline Colby	Phone #:	303-518-9803	
Address:	15635 Pecos St.			
City, State, Zip:	Broomfield, CO 80023			
2nd Phone #:	303-204-0801	Email:	rscolby@gmail.com; jacquie.t.colby@gmail.com	
TECHNICAL REPRESENTATIVE (Consultant, Engineer, Surveyor, Architect, etc.)				
Name:	Alexander Abeyta	Phone #:	303-910-6836	
Address:	11859 Pecos St. #200			
City, State, Zip:	Westminster, CO 80234			
2nd Phone #:	303-452-3300	Email:	alex.abeyta@alexabeyta.com	

DESCRIPTION OF SITE

Address:	15635 Pecos St.
City, State, Zip:	Broomfield, CO 80023
Area (acres or square feet):	4.24 acres
Tax Assessor Parcel Number	0157309001008
Existing Zoning:	A-1
Existing Land Use:	Residential
Proposed Land Use:	Residential
Have you attende	ed a Conceptual Review? YES X NO
If Yes, please list	PRE#: PRE2023-00023
under the autho pertinent requirer Fee is non-refun	nat I am making this application as owner of the above described property or acting rity of the owner (attached authorization, if not owner). I am familiar with all ments, procedures, and fees of the County. I understand that the Application Review dable. All statements made on this form and additional application materials are f my knowledge and belief.
Name:	Ryan Colby Date: 10/25/2023
	Owner's Printed Name
Name:	Ryan Colby
	Owner's Signature

Written Explanation:

For the property of 15635 Pecos Street, we the owners, Ryan and Jacqueline Colby, propose to rezone the property from A-1 to RE, so that we may subdivide the current 4.24 acres into two 2.12-acre lots. The northern lot, on which our house is located, would remain as-is, with the exception of the relocation of the septic system and leach fields to the northwest of the current structure. The southern of these two lots would then be available for a new private, residential property to be built, with access points to Pecos Street. As the current property has access to public water through Mile High Water and utilities through Xcel Energy and United Power, both lots would have access to water and utilities. The southern lot would be able to develop its own septic system and leach fields for sewage.



Written Summary of Neighborhood Meeting:

Prior to the neighborhood meeting, we received four emails regarding our proposal to rezone: one offered support of the proposal and three were in opposition. At the meeting, four people—representing three of the invited fifteen households—were in attendance. Those in attendance were: Ryan and Jacquie Colby (applicants), Alex Abeyta (technical representative), Aaron and Sarah Brucker, Charles Constance, and Barbara Binder (neighbors).

The concerns expressed in the emails and in person at the meeting included a general sense that rezoning from A-1 to RE would impact the "spirit of the neighborhood." Our neighbors fear that rezoning would set a precedent for others to do the same, which would in theory lead to a higher population density and a less rural feel. One neighbor expressed concern over having a "patchwork" of zoning. Two households expressed concern about the specific location of the proposed subdivision—one expressed concern about the proximity a new house would have to their own, and the other expressed concern about losing their view of the mountains.

The concerns regarding the agricultural look and feel of the neighborhood should be assuaged by the fact that our proposed lot sizes are similar to many other nearby properties and are therefore consistent with the already-existing rural nature of the neighborhood. Of our 135 nearest neighbors, 109 have under 2.5 acres. Most of these lots are approximately 2.2 acres, and some are as small as 1 acre. Our two 2.12-acre lots are therefore similar in size to what already exists and will not detract from the agricultural "spirit" of the neighborhood.

In addition, since A-1 and RE are also under the future land use designation of Residential Low, neighbors should find that even when rezoned to RE, our property will comply with the goals of the comprehensive plan for this area.

Other concerns regarded septic tanks, leach fields, and drainage. These concerns will be addressed adequately through the drainage analysis required in the application process.

A final concern voiced by our neighbors regarded an increase in traffic on 156th Avenue. These concerns will be addressed by the required traffic analysis and Trip Generation Letter submitted with our application.

Neighbors who would like to remain informed:

Vanessa and Ian Sievewright vsacchi@gmail.com

Sharon and Peter Doyle doyle.peter.1@gmail.com

Kathy Bogard denverkathy001@gmail.com

Aaron and Sarah Brucker bigwheels30@yahoo.com 720-235-9485 15630 Pecos St Broomfield, CO 80023

Charles Constance chuckaloretta@yahoo.com 303-920-2962 15675 Pecos St Broomfield, CO 80023

Barbara Binder brednib@gmail.com 303-250-5620 15583 Quivas St Broomfield, CO 80023

15635 Pecos st lot subdivision

Mon, May 8, 7:27 PM

Qaisar Khan <qaisar99@gmail.com>

to Sergiy, me,
rscolby@gmail.com
Hello Neighbors:
We got your letter today and we are very much in support of you subdividing the property. We
are in a similar boat where we want to subdivide our lot into three residential lots.
Let us know how we can support each other. We'd be happy to help in anyway we can.
Let us know now we can support each other. We dibe happy to help in anyway we can.
Thank you
Qaisar & Sergiy
15549 Navajo St,
Broomfield, CO 80023
Qaisar M Khan, M.D, F.A.C.C, F.S.C.A.I,
Endovascular Interventional and Implant Cardiologist,
Denver, CO

Vanessa Sievewright <vsacchi@gmail.com>

to rscolby@gmail.com, me, lan

Dear Ryan and Jacquie,

Thank you for informing me of the informational neighborhood meeting. Let me be the first to welcome your family to our wonderful neighborhood! I unfortunately will not be able to attend (the time of the meeting conflicts with bathtime), but I did want to express that I do vehemently disagree with the rezoning of the property. This is an agricultural neighborhood with hobby farms, horses, irrigation rights, and farm animals. I think that changing the zoning is not in the spirit of our neighborhood, and that greater residential density negatively impacts those of us that live and play in our neighborhood for which this lovely place was created and designed. I often ride my horse in the neighborhood, and if this rezoning precedent was created, developers will be swooping up all properties to cannibalize our neighborhood for profit with reckless disregard for all the reasons that make it so incredibly special, bucolic, and peaceful. Moreover, more homes on smaller properties mean more cars and people (that don't fit into the original design of the neighborhood), and subsequently makes riding our horses, walking our dogs, and strolling with our babies increasingly dangerous. I am not trying to be hyperbolic, one child named Teinzen was killed several years ago by a car near the corner of 156th and Lipan. I encourage you to try to embrace the unique beauty and utility of our neighborhood, without trying to change the reasons why we all love to live here.

Sincerely,

Vanessa and Ian Sievewright

--

Vanessa Sievewright, MA, CCC-SLP

Requested Rezoning

Wed, May 17, 6:52 PM

Peter Doyle

<doyle.peter.1@gmail.com>

to rscolby, me, Sharon

Hello, Jacquie and Ryan,

Welcome to you and your family. This is certainly a great, quiet, sparsely-populated secothers. Unincorporated Adams County, and we love it here. Sharon runs a horse riding stable, and we often have trail rides along the road on 156th, Pecos, Navajo, etc., as this is a signed agricultural, rural neighborhood, including Mustang Acres, Northstar Estates, and the north side of 156th. Many strollers, dogs, bikes, and wheelchairs go by every day on 156th.

We raised 2 grown children here, have lived in our home at 15589 Navajo for 22 years, and have adored the view from our house and pasture to the North West, of the Continental Divide and especially Longs Peak, through a narrow view corridor between your home and the home west of you. That view is seen prominently on the Running Wolf Riding Center website, and is a selling point to our Clients. Everyone loves the setting here and that view. Any home on the south of your property would obliterate that view for us.

Your home must have a really majestic view. We would like to maintain our small view, and will defend it any way we can. You wouldn't want a home to spring up west of your house for the same reason.

As each year passes, the traffic on 156th increases, with not only cars, but semi dump trucks, construction machinery, garbage trucks, and landscapers all day, 7 days a week now. We do not need more traffic. Even one additional home would mean a year of construction, which 156th

and the neighborhood cannot support. And each home that goes in anywhere nearby is another reason to widen 156th. Yes, change is inevitable, but some things are worth defending. The A-1 zoning and our quality of life is at the top of that list.

Could you provide a current survey map showing the variances and easements within the 4.24 acres? While I was a previous Secretary of the Board of Mustang Acres Water Company, a property was subdivided, but it turned out that the remaining piece would be too small to build on, due to accidental omissions during the division process, after nuch time and effort,. It would be good to see the exact acreages before we wade through all of this.

It's a bit sad and ironic that only a month after moving in, you want to sell off property, increase our neighborhood density, and in essence ruin the agricultural, pastoral setting which is here, which you say is the reason you moved here.

You are basically asking us to welcome you, as neighbors, when you are acting as developers, disregarding the established neighbors already here.

Will you be offering anything at the informational meeting that you have not provided thus far? I'm not sure we want to be there.

With all due respect, you are absolutely welcome here as a family as anyone would be, but any building on the south of your property will be strongly opposed by us, and we suspect, will be opposed by orhers.

Sincerely,

Sharon and Peter Doyle

Subdividing and rezoning 15635 Pecos St

Sun, May 21, 8:45 AM

Kathy Bogard

<denverkathy001@gmail.com>

to rscolby@gmail.com, me

Hello Ryan and Jacquie and Joshua,

First, welcome to the neighborhood. I hope you are enjoying your new home.

I wanted to let you know my thoughts and feeling on the rezoning and subdivision of your property on 15635 Pecos St into much smaller lots.

I do not want this to occur because we moved out here over 30 years ago and specifically purchased a larger property to get more space in between us and the neighbors as well as large gardens and the ability to have horses. If we wanted higher density housing we would have saved over selves money and purchased a smaller lot but we spent more money to get a larger lot. What would benefit you financially would unfortunately be highly detrimental to us and to be clear I do not want this. Please be aware that some/the majority of the other neighbors feel the same way as I.

In addition, I do not want any type of rezoning from A-1 to RE. We moved out here specifically to obtain A-1 zoning and do not want any precedence being established to be re-zoned to RE. The taxes are higher for RE than A-1.

We do not have anything against you and have not even met you. We do not want smaller lot sizes. We moved here to get the larger lots and for A-1 zoning.

There may also be significant issues with septic tanks and leech fields on smaller lots along with storm water drainage and access roads to Pecos or 156th. Adams has a long list of requirements on these matters.

We real	g value the law-donority look and seed of this area. It is the
	we purchased our property and we don't want to bee that.
	name in the Bront part of your property would be awardly at
	ng noom and Kitchen windows as one
	0
773	
Contact I	nformation (Optional):
Contact I	Aron and Sarah Brucher

about REZONIA	Population Densit	×
11-011-011-011-7	10pm a 11 op VENSI	
		-
tion (Optional):		

Conc	cerns a bout precedent of RE resoring
Box	it in this neighborhood due to A-1 zoning
Her	ing a pathwork of zoning is not a good idea
	erns about storm waker drainage & location of
	leach fields. Increase in non permeable surface are
When	there are already drainage issued is worrisone
-	Information (Optional):
Contact	
Contact Name(s	Barbara Dinder
Name(s	15583 Quivas St.

SPECIAL WARRANTY DEED

State Doc Fee: \$130.50 Recording Fee: \$18.00

THIS DEED is dated the 4th day of April, 2023, and is made between (whether one, or more than one),

Vimonh Chittarath and Viengvone Chittarath

the "Grantor" of the County of and State of and

Ryan Colby and Jacqueline Colby

as Joint Tenants, (whether one, or more than one), the "Grantee", whose legal address is 15635 Pecos Street, Broomfield, CO 80023 of the County of and State of .

WITNESS, that the Grantor, for and in consideration of the sum of , the receipt and sufficiency of which is hereby acknowledged, hereby grants, bargains, sells, conveys and confirms unto the Grantee and the Grantee's heirs and assigns forever, all the real property, together with any improvements thereon, located in the City and County of Adams

and State of Colorado described as follows:

Lot 8, Block 1, NORTHWEST ESTATES, County of Adams, State of Colorado.

also known by street address as: 15635 Pecos Street, Broomfield, CO 80023

TOGETHER with all and singular the hereditaments and appurtenances thereto belonging, or in anywise appertaining, the reversions, remainders, rents, issues and profits thereof, and all the estate, right, title, interest, claim and demand whatsoever of the Grantor, either in law or equity, of, in and to the above bargained premises, with the hereditaments and appurtenances:

TO HAVE AND TO HOLD the said premises above bargained and described, with the appurtenances, unto the Grantee, and the Grantee's heirs and assigns forever. The Grantor, for the Grantor and the Grantor's heirs and assigns, does covenant, grant, bargain, and agree that the Grantor shall and will WARRANT THE TITLE AND DEFEND the above described premises, in the quiet and peaceable possession of the Grantee and the heirs and assigns of the Grantee, against all and every person or persons claiming the whole or any part thereof, by, through, or under the Grantor except and subject to:

Together with all water and water rights apportioned to, appurtenant to and used on the land owned by the grantor, if any.

Together with all mineral and mineral rights apportioned to, appurtenant to and used on the land owned by the grantor, if any.

Subject to general taxes for the calendar year 20<u>7</u> and subsequent years, rights of third parties not show by the public records of which Grantee has actual knowledge, inclusion of the property within any special taxing district, all things of public record to include but not limited to (1.) Declaration of covenants, (2.) Easements of all types, (3.) Restrictions of all types, (4.) Reservations of all types, (5.) Grazing leases, and (6.) Mineral rights owned by Grantor.

IN WITNESS WHEREOF, the Grantor has executed this deed on the date set forth above.

Vimonh Chittarath

Viengyone Chittarath

State of Colorado County of Adams

The foregoing instrument was acknowledged before me this 4th day of April, 2023 by Vimonh Chittarath and

Viengvone Chittarath

Notary Public: Taylor Carlisle

My Commission Expires:

ALEX TAYLOR CARLISLE NOTARY PUBLIC STATE OF COLORADO NOTARY ID 19964012308 MY COMMISSION EXPIRES JULY 27, 2024

Stewart Title File No.: 1960835 Special Warranty Deed CO Page 1 of 1



PO Box 434 Broomfield, CO 80038

April 26, 2023

Ryan Colby 15635 Pecos Street Broomfield, CO 80023

Dear Mr. Colby,


This letter is confirmation that Milc High Water Company has available taps to purchase upon request.

Sincerely,

Renee Loewen

Mile High Water Company - Accountant

720 272-3054



Adams County Health Department

4430 S. Adams County Pkwy.
Brighton, CO 80601
720.523.7023
adcogov.org/health

05/15/2023

Adams County Building Department

RE: Confirmation of intent to allow Onsite Wastewater Treatment System development on subdivided property at current address 15635 Pecos St, Broomfield, CO 80023

This letter is regarding Jacquie Colby's request for a "will-serve" letter from Adams County Health Department (ACHD) for a septic system permit for a parcel that she intends to subdivide from her current property at 15635 Pecos St, Broomfield, CO 80023. Please note that while this address is listed as being in Broomfield, CO, the entire existing property lies within Adams County, CO rather than Broomfield County, CO.

ACHD will allow the construction of an Onsite Wastewater Treatment System (OWTS) for a new home on the subdivided parcel as long as the following stipulations are met:

- 1. A new OWTS installation application and application fee is received for the septic system for the new home prior to starting construction of the OWTS.
- 2. The OWTS must have its own distinct OWTS design document with soil investigation work submitted with the application.
- 3. The applicant may choose anyone with a Professional Engineer's license valid in the State of Colorado to complete the soil investigation work and/or to design the OWTS system. Under certain circumstances as defined in ACHD Regulation O-22, the applicant may instead choose to use a Competent Technician to complete the soil investigation work and/or the design.
- 4. The site will be visited by ACHD for a site evaluation prior to approval and issuance of the OWTS permit. ACHD will verify the proposed design onsite as part of the design evaluation.
- 5. Once ACHD issues the permit for the OWTS, installation of the OWTS may begin. The applicant or general contractor may choose any installer to complete the installation of the OWTS, provided the installer is licensed by ACHD throughout the duration of the OWTS installation process.
- 6. The OWTS will be inspected by ACHD after construction and prior to backfill. The OWTS will be given final approval after all deficiencies are corrected and all documentation is received.

If you have any further questions, please contact me and I will be happy to help clarify any issues I can.

Best,

Kian McIntosh (he/him)

Ku Militah

Environmental Health Specialist I, Water Program ADAMS COUNTY HEALTH DEPARTMENT

7190 Colorado Blvd, Suite 200

Commerce City, CO 80022

303-319-4067 | kmcintosh@adcogov.org | www.adamscountyhealthdepartment.org

Legal Description:

SUB:NORTHWEST ESTATES BLK:1 LOT:8



Legal Description

TREASURER & PUBLIC TRUSTEE

ADAMS COUNTY, COLORADO

Certificate Of Taxes Due

Account Number R0014094 Parcel 0157309001008 Assessed To CHITTARATH VIMONH AND C/O:CHITTARATH VIENGVONE 15635 PECOS ST BROOMFIELD, CO 80023-7411

Certificate Number 2023-227070 Order Number SWAD_1960835ST Vendor ID 2

DATA TRACE 30005 LADYFACE CT STE 200 AGOURA HILLS, CA 91301

Situs Address

15635 PECOS ST

SUB:NORTHWEST ESTATES BLK:1 LOT:8 Fees Balance **Payments** Interest Tax Year Tax Charge \$3,141.82 \$0.00 \$0.00 (\$3,141.82)\$6,283.64 2022 \$3,141.82 Total Tax Charge \$0.00 First Half Due as of 03/02/2023 \$3,141.82 Second Half Due as of 03/02/2023

Tax Billed at 2022 Rates for Tax Area 135 - 135

Authority RANGEVIEW LIBRARY DISTRICT NORTH METRO FIRE RESCUE	Mill Levy 3.6150000* 14.7380000	Amount \$198.07 \$807.49	Values RES IMPRV LAND SINGLE FAMILY RES	Actual \$169,000 \$619,272	Assessed \$11,750 \$43,040
ADAMS COUNTY SD 12 URBAN DRAINAGE SOUTH PLATTE URBAN DRAINAGE & FLOOD CONT	26.9670000 68.3660000 0.1000000 0.9000000	\$1,477.52 \$3,745.77 \$5.48 \$49.31	Total	\$788,272	\$54,790
Taxes Billed 2022 * Credit Levy	114.6860000	\$6,283.64			

ALL TAX SALE AMOUNTS ARE SUBJECT TO CHANGE DUE TO ENDORSEMENT OF CURRENT TAXES BY THE LIENHOLDER OR TO ADVERTISING AND DISTRAINT WARRANT FEES. CHANGES MAY OCCUR; PLEASE CONTACT THE TREASURY PRIOR TO MAKING A PAYMENT AFTER AUGUST 1. TAX LIEN SALE REDEMPTION AMOUNTS MUST BE PAID BY CASH OR CASHIER'S CHECK.

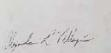
SPECIAL TAXING DISTRICTS AND THE BOUNDARIES OF SUCH DISTRICTS MAY BE ON FILE WITH THE BOARD OF COUNTY COMMISSIONERS, THE COUNTY CLERK, OR, THE COUNTY ASSESSOR.

This certificate does not include land or improvements assessed under a separate account number, personal property taxes, transfer tax, or, miscellaneous tax collected on behalf of other entities, special or local improvement district assessments, or mobile homes, unless specifically mentioned.

I, the undersigned, do hereby certify that the entire amount of taxes due upon the above described parcels of real property and all outstanding lien sales for unpaid taxes as shown by the records in my office from which the same may still be redeemed with the amount required for redemption on this date are as noted herein. In witness whereof, I have hereunto set my hand and seal.

TREASURER & PUBLIC TRUSTEE, ADAMS COUNTY, Lisa L. Culpepper, J.D.

4430 S. Adams County Parkway Brighton, CO 80601





File No./Escrow No.: 1960835 Officer/Escrow Officer: Taylor Carlisle Stewart Title Company 12110 N Pecos St Ste 150 Westminster, CO 80234 (303) 301-7222

Property Address:

15635 PECOS STREET

BROOMFIELD, CO 80023 (ADAMS)

(0157309001008, R0014094)

Borrower:

RYAN COLBY

JACQUELINE COLBY

Seller:

VIMONH CHITTARATH

VIENGVONE CHITTARATH

Settlement Date: 4/4/2023

	Borrowe	ar .
Description	Debit	Credit
Deposits, Credits, Debits	500.00	
Sale Price of Property	\$1,305,000.00	
Deposit Deposit		\$15,000.0
Seller Credit for Closing Costs and Prepaids		\$12,985.0
Subordinate Financing Proceeds from Alliant Credit Union		\$255,229.0
Prorations		
County Taxes 1/1/2023 to 4/4/2023 @ \$6,283.64/Year		\$1,601.0
New Loans		
Loan Amount		\$787,750.0
Appraisal Fee to SWBC Mortgage Corporation	\$600.00	
Credit Report to SWBC Mortgage Corporation	\$110.00	
Flood Certification to SWBC Mortgage Corporation	\$11.50	
Prepaid Interest (161.8700 per day from 4/4/2023 to 5/1/2023)	\$4,370.49	
Homeowner's Insurance Premium (12 mo.) to Auto Owners Insurance	\$2,775.44	
Homeowner's Insurance \$231.29 per month for 3 mo.	\$693.87	
Property Taxes \$523.64 per month for 2 mo.	\$1,047.28	
Aggregate Adjustment	-\$231.37	
Administrative Fee to SWBC Mortgage Corporation	\$1,055.00	
Title Charges		
Title - Lender's Title Insurance to Stewart Title Company	\$781.00	
Title - ALTA 22-06 Location - (with policy) Included Endorsement(s) to Stewart Title Company		Market Control
Title - ALTA 8.1 Environmental Protection Lien 7-1-21 - Included Endorsement(s) to Stewart Title Company		
Title - ALTA 9,10-96 REM-Current Violations - Included Endorsement(s) to Stewart Title Company		
Title - CO 110.1 LP Deletion of Exception Endorsement(s) to Stewart Title Company		
Title - e Record Fee (Buyer/Borrower) to Rocky Mountain Recording Services (R)	\$15.00	
Title - Settlement or closing fee to Stewart Title Company	\$190.00	
Title - Tax Certificate Fee to Rocky Mountain Recording Services (R)	\$35.00	
Title - Lender CPL to Stewart Title Company (STG Remittance for Stewart Title Guaranty: \$25.00)	\$25.00	
Title - Miscellaneous Escrow Charges - Settlement or Closing Fee/Lender Loan Package to Stewart Title Company	\$425.00	
Title - Recording Svc Fee to 3rd Party Provider to Rocky Mountain Recording Services (R)	\$30.00	
Title - Secured Wiring Instruction Service to Stewart Title Company	\$20.00	
Government Recording and Transfer Charges		
Recording fees: Deed to County Recorder \$18.00	\$18.00	
Recording Fees: Mortgage to County Recorder \$68,00	\$68.00	
State Deed Tax/Stamps to County Recorder	\$130.50	The state of the s
Power Of Attorney Recording Fee to Rocky Mountain Recording Services (R) \$13.00	\$13.00	The second second
To a control of the state of th	Debit	Credit
Subtotals	\$1,317,182.71	\$1,072,565.04
Due From Borrower		\$244,617.6
Totals	\$1,317,182.71	\$1,317,182.71

SUBSTITUTE FORM 1099 SELLER STATEMENT: The information contained herein is important tax information and is being furnished to the Internal Revenue Service. If you are required to file a return, a negligence penalty or other sanction will be imposed on you if this item is required to be reported and the IRS determines that it has not been reported.

SELLER INSTRUCTIONS: If this real estate was your principal residence, file form 2119, Sale or Exchange of Principal Residence, for any gain, with your income tax return; for other transactions, complete the applicable parts of form 4797, Form 6252 and/or Schedule D (Form 1040). This transaction need to be report on Form 1099-S if you sign a certification containing assurances that any capital gain from this transaction will be exempt from tax under new IRS Code Section 121. You are required by law to provide the Settlement Agent with your correct taxpayer identification number. If you do not provide the Settlement Agent with your correct taxpayer identification number, you may be subject to civil or criminal penalties imposed by law.

Rezoning Application

Colby Rezoning and Subdivision

15635 Pecos Street

Contents:

Application Checklist	<u>2</u>
Development Application Form	<u>6</u>
Written Explanation of the Project	<u>8</u>
Site Plan Showing Proposed Development	9
Copy of Plat (Current)	10
Copy of Plat (Projected)	11
School Impact Analysis	13
Fire Protection Report	14
Proof of Ownership	15
Proof of Water	16
Proof of Sewer	17
Proof of Utilities	19
Legal Description	
Certificate of Taxes Paid	

Community & Economic Development Department www.adcogov.org



1st Floor, Suite W2000 Brighton, CO 80601-8204 PHONE 720.523.6800 FAX 720.523.6998

SUBDIVISION-MINOR / FINAL

Application submittals must include all documents on this checklist as well as this page. Please use the reference guide (pg. 3) included in this packet for more information on each submittal item.

All applications shall be submitted electronically to epermitcenter@adcogov.org. If the submittal is too large to email as an attachment, the application may be sent as an unlocked OneDrive link. Alternatively, the application may be delivered on a flash drive to the One-Stop Customer Service Center. All documents should be combined in a single PDF. Once a complete application has been received, fees will be invoiced and payable online at https://permits.adcogov.org/CitizenAccess/.

- 1. Development Application Form (pg. 5)
- 2. Application Fees (pg. 2)
- 3. Written Explanation of the Project
- 4. Site Plan Showing Proposed Development
- 5. Copy of Plat prepared by Registered Land Surveyor (pg. 7)
- 6. Subdivision Improvement Agreement (SIA) Application
- 7. School Impact Analysis (contact applicable District)
- 8. Fire Protection Report (required prior to public hearing)
- 9. Proof of Ownership
- 10. Proof of Water and Sewer Services
- 11. Proof of Utilities
- 12.Legal Description
- 13. Statement of Taxes Paid
- 14. Certificate of Notice to Mineral Estate Owners/and Lessees (pg. 12)
- 15. Certificate of Surface Development (pg. 13)
- 16. Subdivision Engineering Review application (2 hard copies) continued on next page...

Community & Economic Development Department www.adcogov.org



4430 South Adams County Parkway 1st Floor, Suite W2000 Brighton, CO 80601-8204 PHONE 720.523.6800 FAX 720.523.6998

Application Fees	Amount	Due
Minor Subdivision (final plat)	\$1,600	After complete application received
Adams County Health Dept	\$150 (public utilities - Level 1), \$210 (individual septic system - Level 2)	After 1st Staff Review is Completed
Soil Conservation	\$100 (less than 5 lots), \$150 (more than 5 lots)	After complete application received
Colorado Geological Survey	\$600 (1-3 dwellings and less than 100 ac)\$900 (< 3 dwellings and less than 100 ac) \$1,550 (between 100 and 500 acres) \$2,500 (500 acres or more)	After complete application received
Engineering Review	\$1,000 (less than 5 lots) \$2,500 (5-25 lots) \$7,500 (greater than 25 lots)	After complete application received
Copying	\$5 per page	Prior to public hearing
Recording *Check made payable to Clerk and Recorder	\$13 first page, \$10 each additional page	Prior to public hearing
Public Land Dedication	Determined during staff review of project	Prior to public hearing

Minor Subdivision (Preliminary/Final Plat) - Guide to Development Application Submittal

The submittal documents for all Land Use/Development Applications are listed below. Detailed explanations of the submittal documents are also provided.

All development application submittals shall comprise of one (1) electronic copy (emailed or delivered on a USB). Application submittals that do not conform to these guidelines shall not be accepted.

3. Written Explanation of the Project:

 A clear and concise, yet thorough, description of the proposal. Please include, if applicable, timeframe, purpose of project, and improvements that will be made to the site

4. Site Plan Showing Proposed Development:

- A detailed drawing of existing and proposed improvements
- Including:
 - o Streets, roads, and intersections
 - o Driveways, access points, and parking areas
 - o Existing and proposed structures, wells, and septic systems,
 - o Easements, utility lines, and no build or hazardous areas
 - o Scale, north arrow, and date of preparation
- An Improvement Location Certificate or Survey <u>may be required</u> during the official review

5. Copy of Plat Prepared by Registered Land Surveyor

 A map or maps together with supporting documentation of certain described land providing permanent and accurate record of the legal description, dedications, exact size, shape, and location of lots, blocks, streets, easements, and parcels

6. Subdivision Improvements Agreement:

- This agreement addresses the manner, timing, and responsibility of completion of all required public improvements (i.e. curb, gutter, and sidewalk)
- Shall include the Word version of the Subdivision Improvements Agreement, all exhibits, and a collateral estimate

7. School Impact Analysis:

- Contact the applicable school district for the analysis
- Should include the increase in elementary, middle, and high school students and the existing school sites and structure of the applicable district in which the subdivision is proposed to be located

8. Fire Protection Report:

• Shall discuss the adequacy of protection within the propose subdivision and be approved by the appropriate fire district

9. Proof of Ownership:

- A deed may be found in the Office of the Clerk and Recorder
- A title commitment is prepared by a professional title company

10. Proof of Water:

- Public utilities A written statement from the appropriate water district indicating that they will provide service to the property **OR** a copy of a current bill from the service provider
- Private utilities Well permit(s) information can be obtained from the Colorado State Division of Water Resources at (303) 866-3587

Proof of Sewer:

- Public utilities A written statement from the appropriate sanitation district indicating that they will provide service to the property
 OR a copy of a current bill from the service provider
- Private utilities A written statement from Adams County Health indicating the viability of obtaining Onsite Wastewater Treatment Systems

11. Proof of Utilities (Gas, Electric, etc):

- A written statement from the appropriate utility provider indicating that they will provide service to the property
- Copy of a current bill from the service provider

12. Legal Description:

- Geographical description used to locate and identify a property
- Visit http://gisapp.adcogov.org/quicksearch/ to find the legal description for your property

13. Statement of Taxes Paid:

- All taxes on the subject property must be paid in full. Please contact the Adams County Treasurer's Office
- Or https://adcotax.com/treasurer/web/

14-15. Certificate of Notice to Mineral Estate Owners/ Certificate of Surface Development:

- The State of Colorado requires notification to mineral rights owners of applications for surface development (i.e. zoning, plats, etc.)
- Mineral or Surface right owners may be found in the title commitment for the subject property
- You may also search the Office of the Clerk and Recorder for any recorded deeds, easements, or other documents.

Subdivision Engineering Review

Level 1-Storm Drainage Plan:

- A level 1 Storm Drainage Plan is a preliminary design plan showing existing and proposed site drainage features or improvements and, is intended to show how the storm drainage will be mitigated.
- See Appendix B of the Development Standards for a plan preparation checklist

Level 2-Storm Drainage Study (SDS):

- A level 2 SDS is a preliminary design report that describes the existing and proposed drainage features and, includes a hydrologic analysis of the proposed site. A Level 2 SDS also includes a drainage plan.
- See Appendix B of the Development Standards for a plan preparation checklist

Level 3-Storm Drainage Study (SDS):

- A level 3 SDS is a preliminary design report that describes the existing and proposed drainage features, includes a hydrologic analysis of the proposed site and hydraulic analysis of all proposed drainage mitigation measures. A Level 3 SDS also includes a drainage plan and construction plans for all drainage mitigation features.
- See Appendix B of the Development Standards for a plan preparation checklist

Traffic Impact Study:

- Intended to forecast and mitigate the transportation and traffic impacts of a proposed land use development or redevelopment project
- See Chapter 8 of the Adams County Development Standards for requirements

Erosion and Sediment Control Plans:

- Erosion and Sediment Control (ESC) plans are construction plans showing the proposed Best Management Practices, or BMP's, that will be used to mitigate erosion and the transport of sediment from a site under construction.
- ESC plans are often done in three (3) phases: Initial, Interim and, Final.
- These plans must also include installation details for each of the BMP's

Construction / Engineering Design Plans:

- A set of maps and/or drawings showing how a proposed development is to be constructed.
- The plans must include:
 - o site maps of the existing conditions and proposed improvements,
 - o installation/construction details for all proposed improvements,
 - survey control (horizontal and vertical) for locating the improvements and,
 - o all necessary specification for the products to be used.
- Construction plans are often broken out for specific improvements; for example: site plan, grading plan, waterline improvement plans, roadways improvements plans, etc.

Community & Economic Development Department www.adcogov.org



4430 South Adams County Parkway 1st Floor, Suite W2000 Brighton, CO 80601-8204 PHONE 720.523.6800 FAX 720.523.6998

DEVELOPMENT APPLICATION FORM

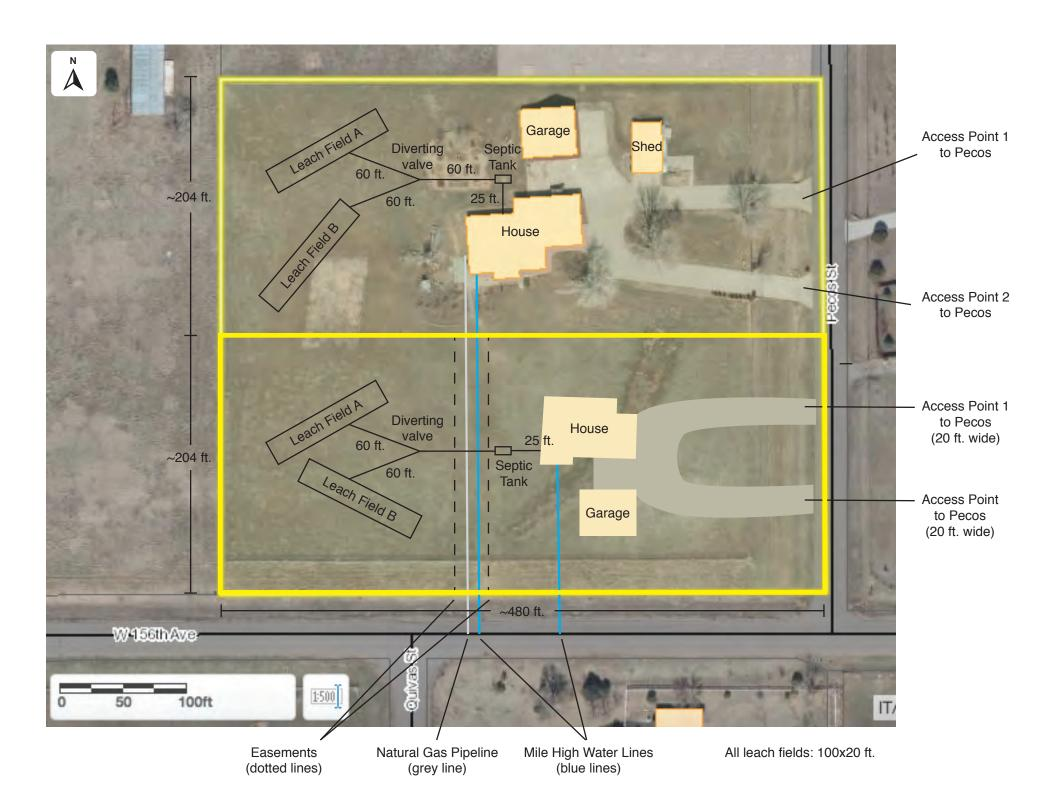
Application Type:					
Subo	ceptual Review division, Preliminary division, Final Correction/ Vacation	Preliminary PUD Final PUD Rezone Special Use	Tempora Variance Conditio Other:		
PROJECT NAME	:				
APPLICANT					
Name(s):			Phone #:		
Address:					
City, State, Zip:					
2nd Phone #:			Email:		
OWNER					
Name(s):			Phone #:		
Address:					
City, State, Zip:					
2nd Phone #:			Email:		
TECHNICAL REPRESENTATIVE (Consultant, Engineer, Surveyor, Architect, etc.)					
Name:			Phone #:		
Address:					
City, State, Zip:					
2nd Phone #:			Email:		

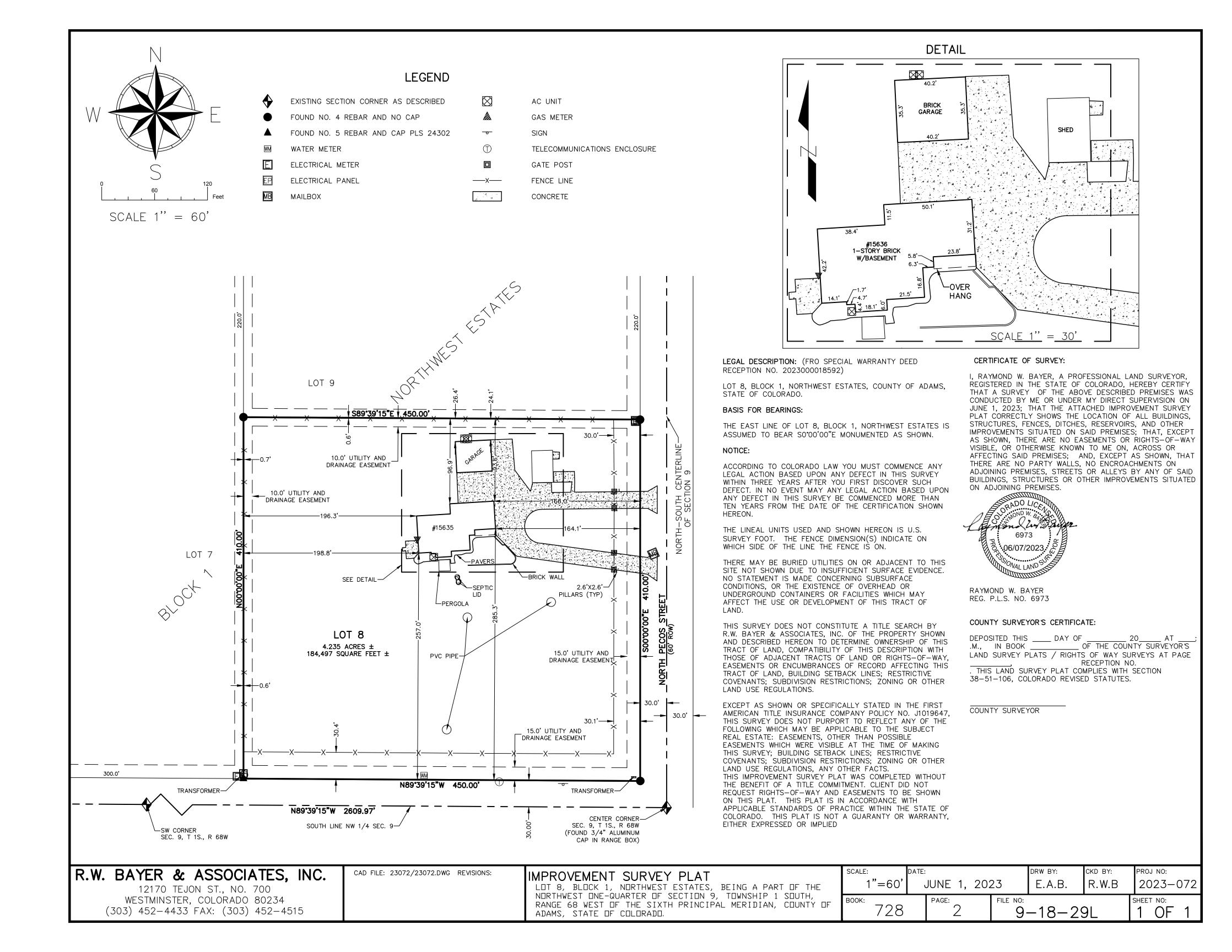
DESCRIPTION OF SITE

Address:	
City, State, Zip:	
Area (acres or square feet):	
Tax Assessor Parcel Number	
Existing Zoning:	
Existing Land Use:	
Proposed Land Use:	
Have you attende	d a Conceptual Review? YES NO NO
If Yes, please list	PRE#:
under the author pertinent requiren Fee is non-refund	at I am making this application as owner of the above described property or acting rity of the owner (attached authorization, if not owner). I am familiar with all nents, procedures, and fees of the County. I understand that the Application Review dable. All statements made on this form and additional application materials are my knowledge and belief.
Name:	Date:
	Owner's Printed Name
Name:	
	Owner's Signature

Written Explanation:

For the property of 15635 Pecos Street, we the owners, Ryan and Jacqueline Colby, propose to subdivide the current 4.24 acres into two 2.12-acre lots. The northern lot, on which our house is located, would remain as-is, with the exception of the relocation of the septic system and leach fields to the northwest of the current structure. The southern of these two lots would then be available for a new private, residential property to be built, with access points to Pecos Street. As the current property has access to public water through Mile High Water and utilities through Xcel Energy and United Power, both lots would have access to water and utilities. The southern lot would be able to develop its own septic system and leach fields for sewage.





COLBY SUBDIVISION

A RESUBDIVISION OF LOT 8, BLOCK 1, NORTHWEST ESTATES
LYING IN THE NW 1/4 OF SECTION 9, TOWNSHIP 1 SOUTH, RANGE 68W
COUNTY OF ADAMS, STATE OF COLORADO

SHEET 1 OF 2

DEDICATION AND OWNERSHIP STATEMENT:

KNOW ALL MEN BY THESE PRESENTS THAT THE UNDERSIGNED, BEING THE OWNER OF LOT 8, BLOCK 1, NORTHWEST ESTATES SUBDIVISION AS RECORDED IN RECEPTION NO. 673391, ADAMS COUNTY RECORDS, BEING A PART OF THE NORTHWEST ONE—QUARTER OF SECTION 9, TOWNSHIP 1 SOUTH, RANGE 68 WEST OF THE 6TH PRINCIPAL MERIDIAN, COUNTY OF ADAMS, STATE OF COLORADO, MORE PARTICULARLY DESCRIBED AS FOLLOWS:

COMMENCING AT AT THE CENTER CORNER SECTION 9 TOWNSHIP 1 SOUTH, RANGE 68 WEST; THENCE N89°39'15"W A DISTANCE OF 30.00 FEET; THENCE N00°00'00"W A DISTANCE OF 30.00 FEET TO THE SOUTHEAST CORNER OF LOT 8, BLOCK 1, NORTHWEST ESTATES SUBDIVISION BEING THE POINT OF BEGINNING; THENCE N89°39'15"W ALONG SOUTH LINE OF SAID LOT 8 A DISTANCE OF 450.00 FEET TO THE SOUTHWEST CORNER OF SAID LOT 8; THENCE N00°00'00"W ALONG WEST LINE OF SAID LOT 8 A DISTANCE OF 410.00 FEET TO THE NORTHWEST CORNER OF SAID LOT 8; THENCE S89°39'15"E ALONG NORTH LINE OF SAID LOT 8 A DISTANCE OF 450.00 FEET TO THE NORTHEAST CORNER OF SAID LOT 8; THENCE S00°00'00"E ALONG THE EAST LINE OF SAID LOT 8 A DISTANCE OF 410.00 FEET TO THE POINT OF BEGINNING. COUNTY OF ADAMS, STATE OF COLORADO.

CONTAINS 184,497 SQUARE FEET OR 4.235 ACRES MORE OR LESS.

EXECUTED THIS ______ DAY OF _____, 20_____

HAVE BY THESE PRESENTS LAID OUT, PLATTED AND SUBDIVIDED THE SAME INTO LOTS AND EASEMENTS AS SHOWN ON THIS PLAT UNDER THE NAME AND STYLE OF COLBY SUBDIVISION.

RYAN COLBY	JACQUIE COLBY
ACKNOWLEDGEMENT:	
STATE OF COLORADO)	
COUNTY OF ADAMS)	
THE FOREGOING WAS ACKNOWLEDGED	· · · · · · · · · · · · · · · · · · ·

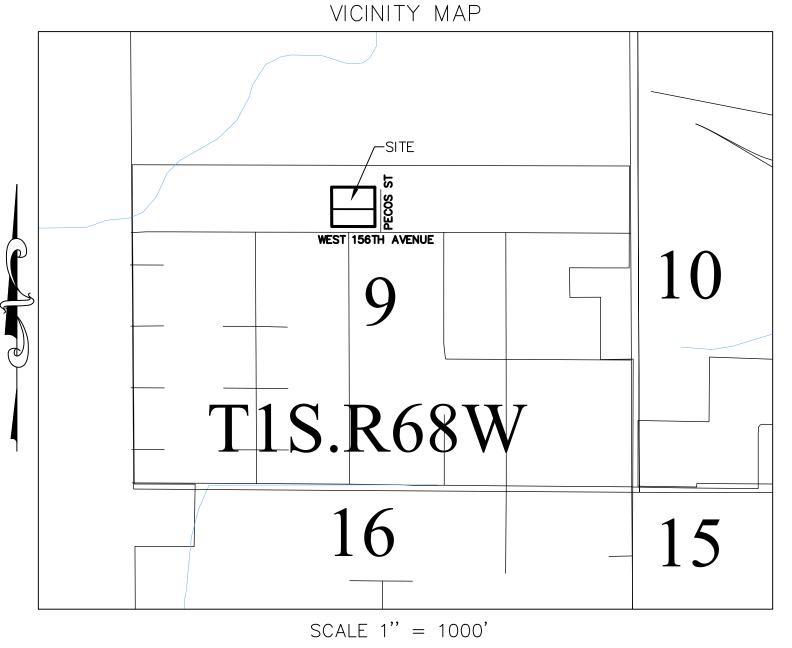
MY COMMISSION EXPIRES:

NOTARY PUBLIC

MY ADDRESS IS: _

PLAT NOTES:

- 1. THE PURPOSE OF THIS PLAT IS TO SUBDIVIDE LOT 8, BLOCK 1, NORTHWEST SUBDIVISION INTO 2 EQUAL LOTS AND DEDICATE A UTILITY EASEMENT IN THE SOUTH HALF OF LOT 8, BLOCK 1 NORTHWEST SUBDIVISION.
- 2. ALL NOTES, DEDICATIONS AND PLAT RESTRICTIONS, AS SHOWN ON THE PLAT OF NORTHWEST SUBDIVISION RECORDED AT RECEPTION NO. B042457 IN THE RECORDS OF ADAMS COUNTY, COLORADO SHALL APPLY UNLESS SPECIFICALLY AMENDED AND SUPERSEDED HEREBY.
- 3. THIS SURVEY DOES NOT CONSTITUTE A TITLE SEARCH BY R.W. BAYER & ASSOCIATES, INC. OF THE PROPERTY SHOWN AND DESCRIBED HEREIN TO DETERMINE OWNERSHIP OF THE TRACT OF LAND, COMPATIBILITY OF THIS DESCRIPTION WITH THOSE OF ADJACENT TRACTS OF LAND OR RIGHTS—OF—WAY, EASEMENTS OR ENCUMBRANCES OF RECORD AFFECTING THIS TRACT OF LAND. R.W. BAYER & ASSOCIATES, INC. HAS RELIED UPON NORTHWEST SUBDIVISION PLAT RECEPTION NO. DATED NOVEMBER 24, 2021, FOR THE PURPOSE OF SHOWING RECORDED EASEMENTS AND RIGHT—OF—WAY ACROSS THESE PREMISES.
- 4. THIS PARCEL OF LAND LIES WITHIN ZONE X (AREAS DETERMINED TO BE OUTSIDE THE 0.2% ANNUAL CHANCE FLOODPLAIN AS DELINEATED IN THE F.E.M.A., FLOOD INSURANCE RATE MAP, MAP NUMBER 08001C0282H, MAP REVISED MARCH 05, 2007.
- 5. DISTANCES ON THIS SUBDIVISION PLAT ARE EXPRESSED IN U.S. SURVEY FEET AND DECIMALS THEREOF. A U.S. SURVEY FOOT IS DEFINED AS EXACTLY 1200/3937 METERS. THE BEARINGS AND DISTANCES SHOWN HEREON ARE AS MEASURED.
- 6. NOTICE: ACCORDING TO COLORADO LAW YOU MUST COMMENCE ANY LEGAL ACTION BASED UPON ANY DEFECT IN THIS SURVEY WITHIN THREE YEARS AFTER YOU FIRST DISCOVER SUCH DEFECT. IN NO EVENT MAY ANY LEGAL ACTION BASED UPON ANY DEFECT IN THIS SURVEY BE COMMENCED MORE THAN TEN YEARS FROM THE DATE OF THE CERTIFICATION SHOWN HEREON.



PREPARED BY:

R.W. BAYER & ASSOCIATES, INC.
12170 TEJON STREET, UNIT 700
WESTMINSTER, COLORADO 80234
(303)452-4433
RWBSURVEYING@HOTMAIL.COM
CAD FILE: 23072/23072.DWG
SHEET 1 OF 2
DATE PREPARED: OCTOBER 20, 2023

PLAT NOTES CONTINUED:

- 7. BASIS FOR BEARINGS: THE SOUTH LINE OF THE NORTHWEST ONE—QUARTER SECTION 9, TOWNSHIP 1 SOUTH, RANGE 68 WEST IS ASSUMED TO BEAR N89°39'15"W MONUMENTED AS SHOWN. ALL BEARINGS SHOWN HEREON ARE RELATIVE THERETO.
- 8. THE POLICY OF THE COUNTY REQUIRES THAT MAINTENANCE ACCESS BE PROVIDED TO ALL STORM DRAINAGE FACILITIES TO ASSURE CONTINUOUS OPERATIONAL CAPABILITY OF THE SYSTEM. THE PROPERTY OWNERS SHALL BE RESPONSIBLE FOR THE MAINTENANCE OF ALL DRAINAGE FACILITIES INCLUDING INLETS, PIPES, CULVERTS, CHANNELS, DITCHES, HYDRAULIC STRUCTURES, AND DETENTION BASINS LOCATED ON THEIR LAND UNLESS MODIFIED BY SUBDIVISION DEVELOPMENT AGREEMENT. SHOULD THE OWNER FAIL TO ADEQUATELY MAINTAIN SAID FACILITIES, THE COUNTY SHALL HAVE THE RIGHT TO ENTER SAID LAND FOR THE SOLE PURPOSE OF OPERATIONS AND MAINTENANCE. ALL SUCH MAINTENANCE COSTS WILL BE ASSESSED TO THE PROPERTY OWNER.
- 9. ANY PERSON WHO KNOWINGLY REMOVES ALTERS OR DEFACES ANY PUBLIC LAND SURVEY MONUMENT OR LAND BOUNDARY MONUMENT OR ACCESSORY COMMITS A CLASS TWO (2) MISDEMEANOR PURSUANT TO STATE STATUTE 18-4-508, C.R.S.
- 10. DATE OF FIELD WORK JUNE 1, 2023.

SURVEYOR'S CERTIFICATE:

I, RAYMOND W. BAYER, A REGISTERED LAND SURVEYOR, REGISTERED IN THE STATE OF COLORADO, DO HEREBY CERTIFY THAT THERE ARE NO ROADS, PIPELINES, IRRIGATION DITCHES OR OTHER EASEMENTS IN EVIDENCE OR KNOWN BY ME TO EXIST ON OR ACROSS THE HEREIN BEFORE DESCRIBED PROPERTY, EXCEPT AS SHOWN ON THIS PLAT. I FURTHER CERTIFY THAT THIS SURVEY WAS PERFORMED BY ME OR UNDER MY DIRECT RESPONSIBILITY, SUPERVISION AND CHECKING, AND THAT THIS PLAT ACCURATELY REPRESENTS SAID SURVEY, AND THAT ALL MONUMENTS EXIST AS SHOWN HEREON.

RAYMOND W. BAYER, REG P.L.S. NO. 6973

REG P.L.S. NO. 0973				
A DDD OVAL C.				
APPROVALS:				
COMMUNITY AND ECO	NOMIC DEVELOPMENT	DEPARTMENT APP	PROVAL:	
APPROVED BY THE A DEPARTMENT THIS	DAMS COUNTY COMMU	JNITY AND ECONO	MIC DEVELOPME	.NT
	DAY OF	, A.D	. 20	
PLANNING AND DEVEL	OPMENT MANAGER			
CERTIFICATE OF T	HE CLERK AND REC	ORDER:		
AND RECORDER, IN T	FOR RECORD IN THE STATE OF COLORA	NDO, AT:_		
BY:		UNTY CLERK AND	RECORDER	

RECEPTION NO.: ____

(FOUND 3/4" ALUMINUM

CAP IN RANGE BOX)

CAD FILE: 23072/23072.DWG SHEET 1 OF 2

DATE PREPARED: OCTOBER 20, 2023

CASE NO. COLBY SUBDIVISION A RESUBDIVISION OF LOT 8, BLOCK 1, NORTHWEST ESTATES LYING IN THE NW 1/4 OF SECTION 9, TOWNSHIP 1 SOUTH, RANGE 68W COUNTY OF ADAMS, STATE OF COLORADO SHEET 1 OF 2 LOT 9 BLOCK 1 NORTHWEST ESTATES SUBDIVISION _10.0' DRAINAGE AND UTILITY EASEMENT 15.0' DRAINAGE AND__ 10.0'→ UTILITY EASEMENT __10.0' DRAINAGE AND UTILITY EASEMENT LOT 1 2.118 ACRES ± 92,248 SQUARE FEET ± LOT 7 BLOCK 1 NORTHWEST ESTATES SUBDIVISION LOT 8 N89°39'15"W 450.00' LOT 2 2.118 ACRES ± 92,248 SQUARE FEET ± 10.0' DRAINAGE AND UTILITY EASEMENT 15.0' DRAINAGE AND UTILITY EASEMENT 30.0' UTILITY EASEMENT DEDICATED PER THIS PLAT _15.0' DRAINAGE AND 10.0'—— UTILITY EASEMENT **~**−30.0'~> S89'39'15"E 180.93' N89°39'15"W 450.00' PREPARED BY: **WEST 156TH AVENUE** R.W. BAYER & ASSOCIATES, INC. N89'39'15"W 2609.97' 12170 TEJON STREET, UNIT 700 (60' ROW) WESTMINSTER, COLORADO 80234 CENTER CORNER-30.0'— (303)452 - 4433SEC. 9, T 1S., R 68W SOUTH LINE NW 1/4 SEC. 9-RWBSURVEYING@HOTMAIL.COM ─SW CORNER

SEC. 9, T 1S., R 68W



1500 E 128th Ave+ Thornton, CO 80241 • Office: (720) 972-4288

Pat Hamilton Chief Operating Officer

September 30, 2023

Mrs. Jacquie Colby jacquie.t.colby@gmail.com Mr. Ryan Colby rscolby@gmail.com

RE: 15635 Pecos St. Subdivision

Dear Mrs. and Mr. Colby,

Thank you for inquiring about the impact to the school district as a result of your request to subdivide a 4.24-acre lot in into two lots to allow for the construction of one additional single-family detached unit.

The District has reviewed the development proposal in terms of (1) available school capacity, (2) required land dedications and/or cash-in-lieu fees and (3) transportation/access considerations. After reviewing the above proposal, the School District finds that it has no objections to your subdivision request. The reason for this position follows:

1. School Capacity.

- a. 15635 Pecos St Colorado Boulevard is currently served by Meridian Elementary School, Rocky Top Middle School and Legacy High School. We estimate a yield of 1 elementary student, 1 middle school student and 1 high school student. Capacity at these schools is expected to be sufficient for the proposed subdivision.
- 2. Land Dedication or cash-in-lieu.
 - a. The size and location of the development indicate that the school district land requirement should be made in the form of cash in lieu of land dedication as per the Adams County Development Standards and Regulations, Section 5-05-04-05.
- 3. Transportation/Access Considerations
 - a. There are no transportation or access concerns.

We appreciate your and the County's cooperation and the opportunity to comment on issues of interest to the County and the District. If you have any further questions or concerns regarding this referral, please contact me via email at pat.hamilton@adams12.org or phone at 720-972-4288.

Sincerely,

Pat Hamilton, Chief Operating Officer



Fire Prevention Division
101 Spader Way
Broomfield, Colorado 80020
720-887-8217 Fax 720-887-8336
www.northmetrofire.org

Steven Gosselin Division Chief

Via e-mail: ddeboskey@adcogov.org

June 28, 2023

Mr. David DeBoskey Planner II, Community and Economic Development Adams County, Colorado 4430 S. Adams County Parkway Brighton, CO 80601

Re: VSP2023-00014

Dear Mr. DeBoskey:

The North Metro Fire Rescue District's Fire Prevention Division has completed a review of the Lot Size Variance request by Ryan Colby Property to be located at 15635 Pecos Street in Broomfield, Colorado. Currently, the Fire District has no comments on the proposed change to this property.

If you have any questions regarding these comments, please contact me at 303-252-3546 or at mprill@northmetrofire.org.

Respectfully,

Michael Prill

Fire Prevention Specialist

Michael Prill

ICC (International Code Council) Inspector II #5280715 - Exp 8/31/2024

CO DFPC (Division of Fire Prevention and Control) Fire Inspector II #186207310 - Exp 3/19/2024

MP/mp

cc: Mr. Justin Blair, Chief Building Official, Adams County Building Safety Division.

Ms. Heather Whitaker, Plans Examiner I, Adams County Building Safety Division.

EPermit Center, All Permit Technicians receive this, Community and Economic

Development.

mp.06.03.23

SPECIAL WARRANTY DEED

State Doc Fee: \$130.50 Recording Fee: \$18.00

THIS DEED is dated the 4th day of April, 2023, and is made between (whether one, or more than one),

Vimonh Chittarath and Viengvone Chittarath

the "Grantor" of the County of and State of and

Ryan Colby and Jacqueline Colby

as Joint Tenants, (whether one, or more than one), the "Grantee", whose legal address is 15635 Pecos Street, Broomfield, CO 80023 of the County of and State of .

WITNESS, that the Grantor, for and in consideration of the sum of , the receipt and sufficiency of which is hereby acknowledged, hereby grants, bargains, sells, conveys and confirms unto the Grantee and the Grantee's heirs and assigns forever, all the real property, together with any improvements thereon, located in the City and County of Adams

and State of Colorado described as follows:

Lot 8, Block 1, NORTHWEST ESTATES, County of Adams, State of Colorado.

also known by street address as: 15635 Pecos Street, Broomfield, CO 80023

TOGETHER with all and singular the hereditaments and appurtenances thereto belonging, or in anywise appertaining, the reversions, remainders, rents, issues and profits thereof, and all the estate, right, title, interest, claim and demand whatsoever of the Grantor, either in law or equity, of, in and to the above bargained premises, with the hereditaments and appurtenances;

TO HAVE AND TO HOLD the said premises above bargained and described, with the appurtenances, unto the Grantee, and the Grantee's heirs and assigns forever. The Grantor, for the Grantor and the Grantor's heirs and assigns, does covenant, grant, bargain, and agree that the Grantor shall and will WARRANT THE TITLE AND DEFEND the above described premises, in the quiet and peaceable possession of the Grantee and the heirs and assigns of the Grantee, against all and every person or persons claiming the whole or any part thereof, by, through, or under the Grantor except and subject to:

Together with all water and water rights apportioned to, appurtenant to and used on the land owned by the grantor, if any.

Together with all mineral and mineral rights apportioned to, appurtenant to and used on the land owned by the grantor, if any.

Subject to general taxes for the calendar year 20<u>7</u> and subsequent years, rights of third parties not show by the public records of which Grantee has actual knowledge, inclusion of the property within any special taxing district, all things of public record to include but not limited to (1.) Declaration of covenants, (2.) Easements of all types, (3.) Restrictions of all types, (4.) Reservations of all types, (5.) Grazing leases, and (6.) Mineral rights owned by Grantor.

IN WITNESS WHEREOF, the Grantor has executed this deed on the date set forth above.

State of Colorado

County of Adams

Vimonh Chittarath

The foregoing instrument was acknowledged before me this 4th day of April, 2023 by Vimonh Chittarath and

Viengvone Chittarath.

Notary Public: Taylor Carlisle

My Commission Expires:

ALEX TAYLOR CARLISLE
NOTARY PUBLIC
STATE OF COLORADO
NOTARY ID 19964012308
MY COMMISSION EXPIRES JULY 27, 2024

Stewart Title File No.: 1960835 Special Warranty Deed CO Page 1 of 1



PO Box 434 Broomfield, CO 80038

April 26, 2023

Ryan Colby 15635 Pecos Street Broomfield, CO 80023

Dear Mr. Colby,

This letter is confirmation that Mile High Water Company has available taps to purchase upon request.

Sincerely,

Renee Loewen

Mile High Water Company - Accountant

720 272-3054



Adams County Health Department

4430 S. Adams County Pkwy. Brighton, CO 80601 720.523.7023 adcogov.org/health

05/15/2023

Adams County Building Department

RE: Confirmation of intent to allow Onsite Wastewater Treatment System development on subdivided property at current address 15635 Pecos St, Broomfield, CO 80023

This letter is regarding Jacquie Colby's request for a "will-serve" letter from Adams County Health Department (ACHD) for a septic system permit for a parcel that she intends to subdivide from her current property at 15635 Pecos St, Broomfield, CO 80023. Please note that while this address is listed as being in Broomfield, CO, the entire existing property lies within Adams County, CO rather than Broomfield County, CO.

ACHD will allow the construction of an Onsite Wastewater Treatment System (OWTS) for a new home on the subdivided parcel as long as the following stipulations are met:

- 1. A new OWTS installation application and application fee is received for the septic system for the new home prior to starting construction of the OWTS.
- 2. The OWTS must have its own distinct OWTS design document with soil investigation work submitted with the application.
- 3. The applicant may choose anyone with a Professional Engineer's license valid in the State of Colorado to complete the soil investigation work and/or to design the OWTS system. Under certain circumstances as defined in ACHD Regulation O-22, the applicant may instead choose to use a Competent Technician to complete the soil investigation work and/or the design.
- 4. The site will be visited by ACHD for a site evaluation prior to approval and issuance of the OWTS permit. ACHD will verify the proposed design onsite as part of the design evaluation.
- 5. Once ACHD issues the permit for the OWTS, installation of the OWTS may begin. The applicant or general contractor may choose any installer to complete the installation of the OWTS, provided the installer is licensed by ACHD throughout the duration of the OWTS installation process.
- 6. The OWTS will be inspected by ACHD after construction and prior to backfill. The OWTS will be given final approval after all deficiencies are corrected and all documentation is received.

If you have any further questions, please contact me and I will be happy to help clarify any issues I can.

Best,

Kian McIntosh (he/him)

Ku Militah

Environmental Health Specialist I, Water Program

ADAMS COUNTY HEALTH DEPARTMENT

7190 Colorado Blvd, Suite 200

Commerce City, CO 80022

303-319-4067 | kmcintosh@adcogov.org | www.adamscountyhealthdepartment.org



May 10, 2023

Jacqueline Colby 15635 N Pecos St Broomfield, CO 80023

Dear Jacqueline Colby:

United Power is the provider of electric service for 15635 N Pecos St, located in the town of Broomfield, County of Broofield, State of Colorado. There is electrical distribution in the area that may or may not need to be upgraded, depending on the requirements of the site, in order to provide capacity and safe reliable power to the area.

Service will be provided according to the rules, regulations, and policies in effect by United Power at the time service is requested.

We look forward to this opportunity to provide electric service. If you have any questions, please give me a call at 303-637-1328. Sincerely,

Marjoria Zamora

Marjorie Zamora

System Design Project Support Specialist



WILL SERVE LETTER

May 15, 2023

Jacque Colby 15635 North Pecos Street Broomfield, CO 80023

Re: Gas Service at 15635 North Pecos Street, Broomfield

Dear Adams County,

This letter is to confirm that Xcel Energy is your utility provider for natural gas. In accordance with our tariffs, on file with and approved by the Colorado Public Utilities Commission, gas facilities can be made available to serve the project at 15635 North Pecos Street, Broomfield, CO 80023. The cost, and whether any reinforcements or extensions are required, for the Company to provide those facilities will be determined by your designer upon receipt of application and project plans.

Your utility service(s) will be provided after the following steps are completed:

- Application submitted to Xcel Energy's "Builders Call Line (BCL)" once your application is accepted you will be assigned a design department representative who will be your primary point of contact
- *Utility design is completed* you must provide your design representative with the site plan, the one line diagrams, and panel schedules for electric and gas loads if applicable
- All documents provided by design representative are signed and returned
- Payment is received (Residential Service Laterals if applicable)
- Required easements are granted you must sign and return applicable easement documents to your Right-of-Way agent
- *Site is ready for utility construction* the site ready information can be found on our website at may be viewed at Construction and Inspection | Xcel Energy.

An estimated scheduled in-service date will be provided once these requirements have been met. It is important to keep in mind that the terms and conditions of utility service, per our tariffs, require that you provide adequate space and an easement on your property for all gas and electric facilities required to serve your project, including but not limited to gas and electrical lines and meters, transformers, and pedestals. General guidelines for requirements can be found on our website at xcelenergy.com/InstallAndConnect.

Xcel Energy looks forward to working with you on your project and if I can be of further assistance, please contact me at the phone number or email listed below.

Sincerely,

Mark Gorsuch Xcel Energy Planner (303) 285-6592

Mailing address: Public Service Company of Colorado 2655 N 63rd St Boulder, CO 80301

Legal Description:SUB:NORTHWEST ESTATES BLK:1 LOT:8



TREASURER & PUBLIC TRUSTEE

ADAMS COUNTY, COLORADO

Certificate Of Taxes Due

Account Number R0014094
Parcel 0157309001008
Assessed To
CHITTARATH VIMONH AND
C/O:CHITTARATH VIENGVONE
15635 PECOS ST
BROOMFIELD, CO 80023-7411

Certificate Number 2023-227070
Order Number SWAD_1960835ST
Vendor ID 2
DATA TRACE
30005 LADYFACE CT STE 200
AGOURA HILLS, CA 91301

Sulling

\$3,141.82

Legal Description

SUB:NORTHWEST ESTATES BLK:1 LOT:8

Situs Address 15635 PECOS ST

Year	Tax	Interest	Fees	Payments	Balance
Tax Charge					
2022	\$6,283.64	\$0.00	\$0.00	(\$3,141.82)	\$3,141.82
Total Tax Charge					\$3,141.82
First Half Due as of 03/02/2023					\$0.00

Tax Billed at 2022 Rates for Tax Area 135 - 135

Second Half Due as of 03/02/2023

Tax Billed at 2022 Rates for Tax Area 135 - 135	Mill Levy	Amount	Values	Actual	Assessed
Authority				\$169,000	\$11,750
RANGEVIEW LIBRARY DISTRICT	3.6150000*	\$198.07	RES IMPRV LAND		
NORTH METRO FIRE RESCUE	14.7380000	\$807.49	SINGLE FAMILY RES	\$619,272	\$43,040
ADAMS COUNTY	26.9670000	\$1,477.52	Total	\$788,272	\$54,790
SD 12	68.3660000	\$3,745.77			
URBAN DRAINAGE SOUTH PLATTE	0.1000000	\$5.48			
URBAN DRAINAGE & FLOOD CONT	0.9000000	\$49.31			
Taxes Billed 2022	114.6860000	\$6,283.64			
* Credit Levy					

ALL TAX SALE AMOUNTS ARE SUBJECT TO CHANGE DUE TO ENDORSEMENT OF CURRENT TAXES BY THE LIENHOLDER OR TO ADVERTISING AND DISTRAINT WARRANT FEES. CHANGES MAY OCCUR; PLEASE CONTACT THE TREASURY PRIOR TO MAKING A PAYMENT AFTER AUGUST 1. TAX LIEN SALE REDEMPTION AMOUNTS MUST BE PAID BY CASH OR CASHIER'S CHECK.

SPECIAL TAXING DISTRICTS AND THE BOUNDARIES OF SUCH DISTRICTS MAY BE ON FILE WITH THE BOARD OF COUNTY COMMISSIONERS, THE COUNTY CLERK, OR, THE COUNTY ASSESSOR.

This certificate does not include land or improvements assessed under a separate account number, personal property taxes, transfer tax, or, miscellaneous tax collected on behalf of other entities, special or local improvement district assessments, or mobile homes, unless specifically mentioned.

I, the undersigned, do hereby certify that the entire amount of taxes due upon the above described parcels of real property and all outstanding lien sales for unpaid taxes as shown by the records in my office from which the same may still be redeemed with the amount required for redemption on this date are as noted herein. In witness whereof, I have hereunto set my hand and seal.

TREASURER & PUBLIC TRUSTEE, ADAMS COUNTY, Lisa L. Culpepper,

J.D.

4430 S. Adams County Parkway Brighton, CO 80601



File No./Escrow No.: 1960835 Officer/Escrow Officer: Taylor Carlisle Stewart Title Company 12110 N Pecos St Ste 150 Westminster, CO 80234 (303) 301-7222

Property Address:

15635 PECOS STREET

BROOMFIELD, CO 80023 (ADAMS)

(0157309001008, R0014094)

Borrower:

RYAN COLBY

JACQUELINE COLBY

Seller:

VIMONH CHITTARATH

VIENGVONE CHITTARATH

Settlement Date: 4/4/2023

		11 mm 12 - 12	
Description	Borrower		
	Debit	Credit	
Deposits, Credits, Debits			
Sale Price of Property	\$1,305,000.00		
Deposit		\$15,000.0	
Seller Credit for Closing Costs and Prepaids		\$12,985.0	
Subordinate Financing Proceeds from Alliant Credit Union		\$255,229.0	
Progations			
County Taxes 1/1/2023 to 4/4/2023 @ \$6,283.64/Year		\$1,601.0	
HewLoans			
Loan Amount		\$787,750.0	
Appraisal Fee to SWBC Mortgage Corporation	\$600.00		
Credit Report to SWBC Mortgage Corporation	\$110.00		
Flood Certification to SWBC Mortgage Corporation	\$11.50		
Prepaid Interest (161.8700 per day from 4/4/2023 to 5/1/2023)	\$4,370.49		
Homeowner's Insurance Premium (12 mo.) to Auto Owners Insurance	\$2,775.44		
Homeowner's Insurance \$231.29 per month for 3 mo.	\$693.87		
Property Taxes \$523.64 per month for 2 mo.	\$1,047.28		
Aggregate Adjustment	-\$231.37		
Administrative Fee to SWBC Mortgage Corporation	\$1,055.00		
Fitle Charges			
Title - Lender's Title Insurance to Stewart Title Company	\$781.00		
Title - ALTA 22-06 Location - (with policy) Included Endorsement(s) to Stewart Title Company			
Title - ALTA 8.1 Environmental Protection Lien 7-1-21 - Included Endorsement(s) to Stewart Title Company			
Title - ALTA 9.10-06 REM-Current Violations - Included Endorsement(s) to Stewart Title Company			
Title - CO 110.1 LP Deletion of Exception Endorsement(s) to Stewart Title Company			
Title - e Record Fee (Buyer/Borrower) to Rocky Mountain Recording Services (R)	\$15.00		
Title - Settlement or closing fee to Stewart Title Company	\$190.00		
Title - Tax Certificate Fee to Rocky Mountain Recording Services (R)	\$35.00		
Title - Lender CPL to Stewart Title Company (STG Remittance for Stewart Title Guaranty: \$25.00)	\$25.00		
Title - Miscellaneous Escrow Charges - Settlement or Closing Fee/Lender Loan Package to Stewart Title Company	\$425.00		
Title - Recording Svc Fee to 3rd Party Provider to Rocky Mountain Recording Services (R)	\$30.00		
Title - Secured Wiring Instruction Service to Stewart Title Company	\$20.00		
Sovernment Recording and Transfer Charges			
Recording fees: Deed to County Recorder \$18.00	\$18.00		
Recording Fees: Mortgage to County Recorder \$68.00	\$68.00		
State Deed Tax/Stamps to County Recorder	\$130.50		
Power Of Attorney Recording Fee to Rocky Mountain Recording Services (R) \$13.00	\$13.00		
The common free control in the control of the contr	Debit	Credit	
Subtotals	\$1,317,182.71	\$1,072,565.04	
Due From Borrower	VI,VII, IOZII I	\$244,617.67	
Totals Control of the	\$1,317,182.71	\$1,317,182.71	

SUBSTITUTE FORM 1099 SELLER STATEMENT: The information contained herein is important tax information and is being furnished to the Internal Revenue Service. If you are required to file a return, a negligence penalty or other sanction will be imposed on you if this item is required to be reported and the IRS determines that it has not been reported.

SELLER INSTRUCTIONS: If his real estate was your principal residence, file form 2119, Sale or Exchange of Principal Residence, for any gain, with your income tax return; for other transactions, complete the applicable parts of form 4797, Form 6252 and/or Schedule D (Form 1040). This transaction does not need to be report on Form 1099-S if you sign a certification containing assurances that any capital gain from this transaction will be exempt from tax under new IRS Code Section 121. You are required by law to provide the Settlement Agent with your correct taxpayer identification number. If you do not provide the Settlement Agent with your correct taxpayer identification number, you may be subject to civil or criminal penalties imposed by