Community & Economic Development Department www.adcogov.org



1st Floor, Suite W2000
Brighton, CO 80601-8204
PHONE 720.523.6800
FAX 720.523.6998

# **CONDITIONAL USE PERMIT**

Application submittals must include all documents on this checklist as well as this page. Please use the reference guide (pgs. 3-4) included in this packet for more information on each submittal item.

All submittals shall include one (1) hard copy of all documents and one (1) electronic copy with all documents combined in a single PDF. For hard copies, each document shall be labeled or tabbed with the corresponding checklist number.

<b>1</b> .	Development Application Form (pg. 5)
<b>2</b> .	Application Fees (see pg. 2)
<b>3</b> .	Written Explanation of the Project
4.	Site Plan Showing Proposed Development
<b>5</b> .	Proof of Ownership (warranty deed or title policy)
<b>6</b> .	Proof of Water and Sewer Services
<b>7</b> .	Proof of Utilities (e.g. electric, gas)
8.	Legal Description
<b>9</b> .	Certificate of Taxes Paid
10	.Certificate of Notice to Mineral Estate Owners/and Lessees(pg. 7)
11	.Certificate of Surface Development (pg. 8-10)
Suppl	emental Items (if applicable) *Contact County staff for supplemental forms
<u> </u>	Traffic Impact Study
2.	Neighborhood Meeting Summary
3.	Solid waste transfer station*
4.	Solid waste composting facility*
5.	Scrap tire recycling facility*
☐ 6.	Inert fill*

Community & Economic Development Department www.adcogov.org



4430 South Adams County Parkway 1st Floor, Suite W2000 Brighton, CO 80601-8204 PHONE 720.523.6800 FAX 720.523.6998

# **DEVELOPMENT APPLICATION FORM**

Application Type	e:		
Sub	ceptual Review Preliminary PUD division, Preliminary Final PUD division, Final Rezone Correction/ Vacation Special Use	Tempora Variance Condition Other:	•
PROJECT NAME	Lighthouse on Florence		
APPLICANT			
Name(s):	Terri Carlson	Phone #:	720.883.1110
Address:	14040 Florence Ct		
City, State, Zip:	Brighton, CO 80602		
2nd Phone #:	720.725.6477	Email:	terri@etcmail.co
OWNER			
Name(s):	Edward and Terri Carlson	Phone #:	720.883.1110
Address:	14040 Florence Ct		
City, State, Zip:	Brighton, CO 80602		
2nd Phone #:	720.725.6477	Email:	terri@etcmail.co
TECHNICAL RE	PRESENTATIVE (Consultant, Engir	neer, Surve	yor, Architect, etc.)
Name:	Terri Carlson	Phone #:	720.883.1110
Address:	14040 Florence Ct		
City, State, Zip:	Brighton, CO 80602		
2nd Phone #:	720.725.6477	Email:	terri@etcmail.co

# **DESCRIPTION OF SITE**

Address:	14040 Florence Ct
City, State, Zip:	Brighton, CO 80602
Area (acres or square feet):	2.63 acres
Tax Assessor Parcel Number	0157122103005
Existing Zoning:	RE
Existing Land Use:	Residential
Proposed Land Use:	Residential
Have you attende	d a Conceptual Review? YES NO X
If Yes, please list	PRE#:
under the author pertinent requirem Fee is non-refund	at I am making this application as owner of the above described property or acting rity of the owner (attached authorization, if not owner). I am familiar with all nents, procedures, and fees of the County. I understand that the Application Review dable. All statements made on this form and additional application materials are my knowledge and belief.
Name:	Terri Carlson Date: November 10, 2023
Name:	Owner's Printed Name  Owner's Signature

# 3 Explanation of Project

Light on the Hill Assisted Living Ltd, dba Lighthouse on Florence will provide residential assisted living for persons in need of non-medical and/or memory care. We anticipate opening in Spring 2024.

Our passion is to provide timely, caring service to our residents. We strive to offer the highest quality home-style environment, safe, clean and well-staffed with caring professionals. Lighthouse will provide private and semi-private rooms, our services will include: three on-site chef-prepared meals daily, on-site activities, including arts and crafts, games, laundry/cleaning service, and more, all are a part of the Lighthouse experience.

Residents will enjoy family-style meals and activities, providing them with strong social interaction and bonding opportunities – ideals that have been shown to prolong life in seniors and reduce potential depression in addition to assistance with their basic daily needs.

Every day, we hear stories from friends and family, as well as our own experiences of people needing care and not receiving quality, timely care. Ed experienced both of his parents being in nursing homes, neither receiving reliable care. They would wait many hours for help.

A few years ago, a good friend of ours was in a local nursing facility and was raped by an orderly. The staff destroyed the bed linens before informing the family of what happened, so there was no evidence.

We were in a class a couple of weeks ago on residential assisted living, and one of the instructors shared how his mother was in a facility. She slipped in the restroom and help never came. She hit her head on the sink, which caused a brain bleed. It was 7-8 hours before anyone found her. The ER doctors testified that if they had found her within the first 1-2 hours, her chance of survival would have been 99%; as it was, she passed the next day.

Time and again, we hear stories where families are losing their loved ones due to poor quality care and understaffed facilities. It is our desire to help alleviate this high risk to our seniors.

Lighthouse on Florence will have a maximum resident-caregiver ratio of 6:1 daytime and 12:1 night-time awake. We will implement a monitoring system that provides location, health, and call system needs for the residents. Residents will wear a watch-like device that allows them to page for help; it predicts and notifies caregivers of a fall, as well as other medical issues. The monitoring system can even geo-fence the resident. Caregivers also wear the compatible device, enabling them to hear the resident's call from anywhere.

Rarely will our resident's drive; therefore, there will be little to no traffic impact. Currently, this house has five driving residents, plus it hosts as an Airbnb of up to 14 guests; the residents will be relocating, the Airbnb will cease, and be replaced with the staff and visitors to our residents.

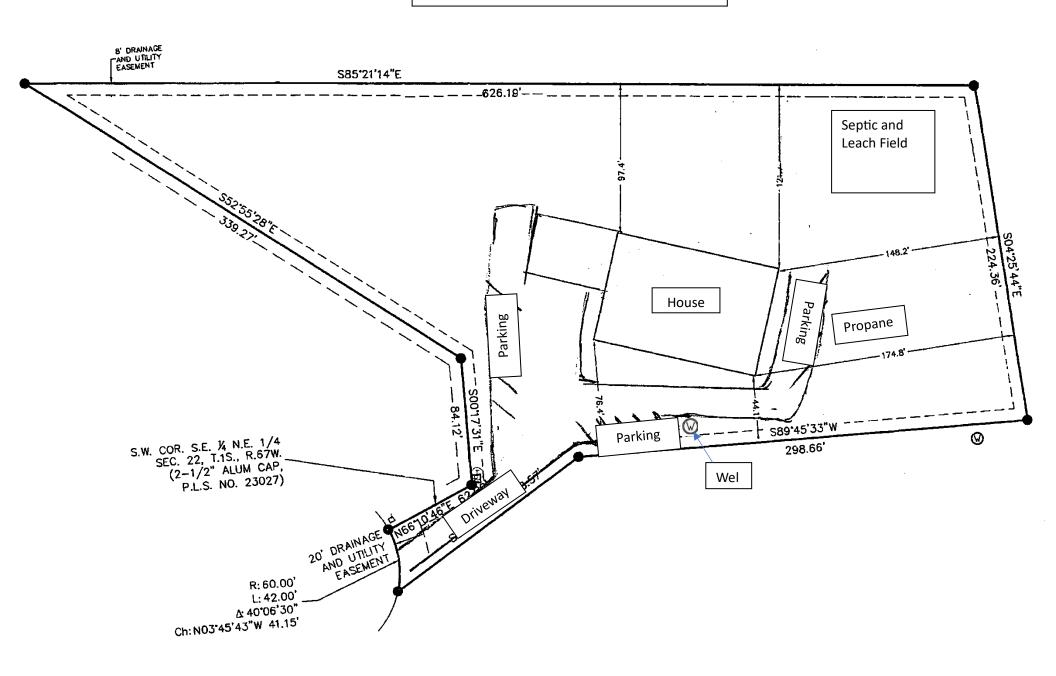
# 4 Site Plan

There will be no new building or development. We will be using the current house located at:

14040 Florence Ct

Brighton, CO 80602

# 4 Site Plan



# F-RECORI



E-RECORDED

## **Warranty Deed**

(Pursuant to 38-30-113 C.R.S.)

State Documentary Fee	
Date:	
6-20-16	
\$ 9 00	

June 22,2016 by BRUNILDA P. SHELBY Grantor(s), of the County of ADAMS and State of THIS DEED, made on COLORADO for the consideration of (\$90,000.00) \*\*\* Ninety Thousand and 00/100 \*\*\* dollars in hand paid, hereby sells and conveys to EDWARD R. CARLSON AND TERRI LYNN CARLSON Grantee(s), as Joint Tenants, whose street address is 11741 KEARNEY CIR THORNTON, CO 80233, County of ADAMS, and State of COLORADO, the following real property in the County of Adams, and State of Colorado, to wit:

LOT 3, BLOCK 3, THE RIDGE AT RIVERDALE SUBDIVISION, COUNTY OF ADAMS, STATE OF COLORADO.

also known by street and number as: 14040 FLORENCE COURT BRIGHTON CO 80602

with all its appurtenances and warrants the title to the same, subject to general taxes for the year 2016 and those specific Exceptions described by reference to recorded documents as reflected in the Title Documents accepted by Grantee(s) in accordance with Record Title Matters (Section 8.2) of the Contract to Buy and Sell Real Estate relating to the above described real property; distribution utility easements, (including cable TV); those specifically described rights of third parties not shown by the public records of which Grantee(s) has actual knowledge and which were accepted by Grantee(s) in accordance with Off-Record Title Matters (Section 8.3) and Current Survey Review (Section 9) of the Contract to Buy and Sell Real Estate relating to the above described real property; inclusions of the Property within any special tax district; Any special assessment if the improvements were not installed as of the date of Buyer's signature on the Contract to Buy and Sell Real Estate, whether assessed prior to or after Closing; and other NONE

State of COLORADO

) ss.

County of ARAPAHOE

The foregoing instrument was acknowledged before me on this day of

by BRUNILDA P. SHELBY

Notary Public My commission/expires

When Recorded Return to:

EDWARD R. CARLSON AND TERRI LYNN CARLSON

11741 KEARNEY CIR THORNTON, CO 80233



K70493288

**GINNY FERARESE NOTARY PUBLIC** STATE OF COLORADO NOTARY ID 19934010882

MY COMMISSION EXPIRES 07/26/2017



### **REAL PROPERTY TRANSFER DECLARATION - (TD-1000)**

### **GENERAL INFORMATION**

**Purpose:** The Real Property Transfer Declaration provides essential information to the county assessor to help ensure fair and uniform assessments for all property for property tax purposes. Refer to 39-14-102(4), Colorado Revised Statutes (C.R.S.).

**Requirements:** All conveyance documents (deeds) subject to the documentary fee submitted to the county clerk and recorder for recordation must be accompanied by a Real Property Transfer Declaration. This declaration must be completed and signed by the grantor (seller) or grantee (buyer). Refer to 39-14-102(1)(a), C.R.S.

**Penalty for Noncompliance:** Whenever a Real Property Transfer Declaration does not accompany the deed, the clerk and recorder notifies the county assessor who will send a notice to the buyer requesting that the declaration be returned within thirty days after the notice is mailed.

If the completed Real Property Transfer Declaration is not returned to the county assessor within the 30 days of notice, the assessor may impose a penalty of \$25.00 or .025% (.00025) of the sale price, whichever is greater. This penalty may be imposed for any subsequent year that the buyer fails to submit the declaration until the property is sold. Refer to 39-14-102(1)(b), C.R.S.

**Confidentiality:** The assessor is required to make the Real Property Transfer Declaration available for inspection to the buyer. However, it is only available to the seller if the seller filed the declaration. Information derived from the Real Property Transfer Declaration is available to any taxpayer or any agent of such taxpayer subject to confidentiality requirements as provided by law. Refer to 39-5-121.5, C.R.S. and 39-13-102(5)(c), C.R.S.

1.	Address and/or legal description of the real property sold: Please do not use P.O. Box numbers 14040 FLORENCE COURT BRIGHTON CO 80602
2.	Type of Property purchased: Single Family Residential Townhome Condominium Multi-Unit Res  Commercial Industrial Agricultural Mixed Use X Vacant Land Other
3.	Date of Closing: Tune 77, 70%  Date of Contract if different than date of closing: April 25, 2016
4.	Total sale price: Including all real and personal property. \$90,000.00
5.	Was any personal property included in the transaction? Personal property would include, but not limited to, carpeting, draperies, free standing appliances, equipment, inventory, furniture. If the personal property is not listed, the entire purchase price will be assumed to be for the real property as per 39-13-102, C.R.S.  Yes  No  If yes, approximate value \$  Describe:
6.	Did the total sale price include a trade or exchange of additional real or personal property? If yes, give the approximate value of the goods or services as of the date of closing.  Yes X No If yes, value \$ If yes, does this transaction involve a trade under IRS Code Section 1031?  Yes X No
7.	Was 100% interest in the real property purchased? Mark "no" if only a partial interest is being purchased.  X Yes No If no, interest purchased:
8.	Is this a transaction among related parties? Indicate whether the buyer or seller are related. Related parties include persons within the same family, business affiliates, or affiliated corporations.  Yes X No
9.	Check any of the following that apply to the condition of the improvements at the time of purchase:  New Excellent Good Average Fair Poor Salvage
If t	the property is financed, please complete the following:
10	. Total amount financed: N/A
11	. Type of financing: (Check all that apply)  New Assumed Seller Third Party Combination; Explain

12. Terms:	
Variable; Starting interest rate	
Fixed; Interest rate	%
Length of time	years
Balloon Payment	Yes No If yes, amount Due Date
13. Mark any that apply:	ler assisted down payment, Seller concessions, Special terms or financing.
If marked, please specify:	
For properties <u>other</u> than residential (F please complete questions 14-16 if app	Residential is defined as: single family detached, townhomes, apartments, and condominiums) blicable. Otherwise, skip to #17 to complete.
14. Did the purchase price include a fr If yes, franchise or license fee valu	
15. Did the purchase price involve an If yes, date of contract:	installment land contract? Yes X No
16. If this was a vacant land sale, was X Yes No	an on-site inspection of the property conducted by the buyer prior to the closing?
X Yes No	
X Yes No	an on-site inspection of the property conducted by the buyer prior to the closing?
X Yes No	
X Yes No	
X Yes No  Remarks: Please include any additiona	al information concerning the sale you may feel is important.
X Yes No  Remarks: Please include any additionation and the second secon	al information concerning the sale you may feel is important.
X Yes No  Remarks: Please include any additional additi	Il information concerning the sale you may feel is important.  I-16  the transaction sign the document, and include an address and a daytime phone number.
X Yes No  Remarks: Please include any additionation and the second secon	Il information concerning the sale you may feel is important.  I-16  the transaction sign the document, and include an address and a daytime phone number.
X Yes No  Remarks: Please include any additional additi	Il information concerning the sale you may feel is important.  I-16  the transaction sign the document, and include an address and a daytime phone number.
X Yes No  Remarks: Please include any additional additi	Il information concerning the sale you may feel is important.  I-16  the transaction sign the document, and include an address and a daytime phone number.
X Yes No  Remarks: Please include any additional additi	Il information concerning the sale you may feel is important.  I-16  the transaction sign the document, and include an address and a daytime phone number.
X Yes No  Remarks: Please include any additional No  17. Signed on this day of 4-2  Have at least one of the parties to Signature of Grantee (Buyer)  Edward R Cau	Il information concerning the sale you may feel is important.  I-16  the transaction sign the document, and include an address and a daytime phone number.
X Yes No  Remarks: Please include any additional No  17. Signed on this day of 4-2  Have at least one of the parties to Signature of Grantee (Buyer)  Edward R Cau	Il information concerning the sale you may feel is important.  I-16  the transaction sign the document, and include an address and a daytime phone number.
X Yes No  Remarks: Please include any additional and the second of the parties to Signature of Grantee (Buyer)  Edward R. CARLSON	Il information concerning the sale you may feel is important.  1–16  the transaction sign the document, and include an address and a daytime phone number.
X Yes No  Remarks: Please include any additional No  17. Signed on this day of 4-2  Have at least one of the parties to Signature of Grantee (Buyer)  Edward R Cau	Il information concerning the sale you may feel is important.  I-16  the transaction sign the document, and include an address and a daytime phone number.
X Yes No  Remarks: Please include any additional and the second of the parties to Signature of Grantee (Buyer)  Edward R. CARLSON	Il information concerning the sale you may feel is important.  I-16  the transaction sign the document, and include an address and a daytime phone number.
Remarks: Please include any additional and the second seco	information concerning the sale you may feel is important.  I-16  the transaction sign the document, and include an address and a daytime phone number.  X or Grantor (Seller)
Remarks: Please include any additional and the second state of the parties to Signature of Grantee (Buyer)  Educate Remarks: Please include any additional and the second state of the parties to Signature of Grantee (Buyer)  Educate Remarks: Please include any additional and the second state of the parties to Signature of Grantee (Buyer)  Educate Remarks: Please include any additional and the second state of the parties to Signature of Grantee (Buyer)  Educate Remarks: Please include any additional and the second state of the parties to Signature of Grantee (Buyer)  Educate Remarks: Please include any additional and the second state of the parties to Signature of Grantee (Buyer)  Educate Remarks: Please include any additional and the second state of the parties to Signature of Grantee (Buyer)  Educate Remarks: Please include any additional and the second state of the parties to Signature of Grantee (Buyer)  Educate Remarks: Please include any additional and the second state of the parties to Signature of Grantee (Buyer)  Educate Remarks: Please Include any additional and the second state of the parties to Signature of Grantee (Buyer)  Educate Remarks: Please Remark	Information concerning the sale you may feel is important.  I—IG  the transaction sign the document, and include an address and a daytime phone number.  X or Grantor (Seller)  Social Section 1. The sale you may feel is important.
Remarks: Please include any additional and the second seco	Information concerning the sale you may feel is important.    I - I G     the transaction sign the document, and include an address and a daytime phone number.   X   or Grantor (Seller)     Local
Remarks: Please include any additional and the second state of the parties to Signature of Grantee (Buyer)  Educate Remarks: Please include any additional and the second state of the parties to Signature of Grantee (Buyer)  Educate Remarks: Please include any additional and the second state of the parties to Signature of Grantee (Buyer)  Educate Remarks: Please include any additional and the second state of the parties to Signature of Grantee (Buyer)  Educate Remarks: Please include any additional and the second state of the parties to Signature of Grantee (Buyer)  Educate Remarks: Please include any additional and the second state of the parties to Signature of Grantee (Buyer)  Educate Remarks: Please include any additional and the second state of the parties to Signature of Grantee (Buyer)  Educate Remarks: Please include any additional and the second state of the parties to Signature of Grantee (Buyer)  Educate Remarks: Please include any additional and the second state of the parties to Signature of Grantee (Buyer)  Educate Remarks: Please Include any additional and the second state of the parties to Signature of Grantee (Buyer)  Educate Remarks: Please Remark	Information concerning the sale you may feel is important.    I - I G     the transaction sign the document, and include an address and a daytime phone number.   X   or Grantor (Seller)     Local

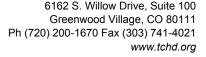
# Form No.

# WELL CONSTRUCTION AND YIELD ESTIMATE REPORT

State of Colorado, Office of the State Engineer

For Office Use Only
RECEIVED

orm No.		State of Colorac	do, Office of	the State Eng	202 866 3581			
SWS-31	1313 Sherman St., Room 821, Denver, CO 80203 303.866.3581  www.water.state.co.us and dwrpermitsonline@state.co.us							0
0/2016	www.	water.state.co.	- :	SEP 2 3 201	9			
Vell Permit N	lumber: 80971-F	83218-6	Receipt N	umber: 36/90	) L L		ER RESOURC	
wner's Well	Designation:					SI	ATE ENGINEE COLO	R
Vell Owner N	lame: Edward & Te	rri Carlson	Ti Duinham	Co 90602				
Well Location	Street Address: 1	4040 Florence C	t Brighton ,	O Northir	ng: 4422298 Co	ounty: Adams		
SPS Well Loca	ation: Zone 12	• Zone 13 Ea	sting: 511120	J.O HOTCH	Dange 6	7 F 0	- W • , 6th	_ P.M.
egal Well Lo	cation: SE 1/4	, <u>NE</u> 1/4, S	ec., <u>zz</u>	TVVP.	ft fr	om E or W	section li	ne
tances from S	ection Lines:	11101111	N or 3 [	section till		, Fili	ng (Unit)	-
division:					, 201	had: Mud Rota	rv	
Ground Surfa	ce Elevation:	feet	Date Com	pleted: <u>08/0</u>	2/2019 Drilling Met 000 feet De	pth Completed	1. 1000	feet
Completed A	quifer Name : Fo	xhill	To	otal Depth: 1	000 feet De	Notification Giv	ren: 05/24/201	19
Advance Not	ification: Was No	tification Requir	ed Prior to (	Construction?	Yes No, Date Nultiple Confining Layers	) III aramie	-Fox Hills	
. Aquifer Typ	e Type I (	One Confining La	ayer)			Type III	(alluvial/colluv	vial)
(Check one		Not overlain by	Type III)	Type II (	Overlain by Type III)		m (ft)	To (ft)
. Geologic L					12. Hole Diameter (in.	.) FIO	0	1000
	Type Type	Grain Size	Color	Water Loc.	7-7/8	-	0	
Depth	top soil/clay							
0-20								
20-60	clay/shale				13. Plain Casing		From (ft)	To (ft)
60-80	shale/coal				OD (in) Kind	Wall Size (in)	-1	900
80-380	shale				5-9/16 Steel	.188	-1	
380-400	shale/sand							
400-580	shale							
580-600	shale/coal/shale							
600-720	shale				Perforated Casing			To (ft)
720-740	shale/caol				OD (in) Kind	Wall Size (in		1000
740-800	shale				5-9/16 Steel	.188	900	1000
800-900	shale/coal/shale			+				
	coal/shale/sand			_				
900-1000	sand			+				
1000-1010	shale			+	14. Filter Pack:	15. Pa	cker Placeme	nt:
					Material	Type		-
				-	Size	_		
					Interval	Depth	1	
			-		16. Grouting Record			
			-		Material Amount	t Density		
					Portland 720 gal	llon 120 bag	5 0-700	positive
Remarks:					182			displacement
					Bentonite	3		
					1 t Beed Olbe			
	tion: Type HTH		Charlet	hay if Tost D	ata is submitted on Forr	n Number GWS	-39, Well Yield	Test Report
18. Well Yie	ld Estimate Data:		Lineck	DOX II TESCO	aca is submitted			
Well Yiel	d Estimate Method	: submersible		Fatimatos	Production Rate 15	gpm.		
Static Le	evel: 440							
	ne measured:	8/8/2019		Estimate	Length (hrs) 2			
						This desument	is signed (or nam	e entered if
10 I have rea	nd the statements ma	de herein and knov	v the contents	thereof, and the	ey are true to my knowledge tion Rules, 2 CCR 402 2. The	e. This document	ent that contains	s false
filing online) a	and certified in accord	ance with Rule 17	.4 of the Wate	r Well Construct	ey are true to my knowledge tion Rules, 2 CCR 402 2. The es up to \$1,000 and/or revoc pliance with Rule 17.4.	ation of the cont	acting license. I	f filing online
statements is	a violation of section	37 91 108(1)(e), C	.R.S., and is pu	unishable by fine	aliance with Rule 17.4.			
the State Engi	neer considers the en	try of the licensed	contractor's n	iame to be comp				Number:
Company Na			Email:		Phone v	v/area code: 303) 857-2041	698	
Glover's Dri			glover028	85@gmail.con	n (	303) 037-20-11		
	ress: 7261 CR 31 Fe	ort Lutpon, Co 8	9521				In the	
Mailing Add	TESS: /ZDI CK 31 FG	nline)	Print I	Name and Tit	le		Date:	
Sign (or ent	er name if filing o	010		than M Glover			09/21/	2019
Lon	athanth	Vore	\					
- 11111	TI I TEATVIE TI	· WALLE	1					





# Permit to Install An On-site Waste Water Treatment System

PROPERTY INFORMATION: OWNER INFORMATION: Terri Carlson

Address: 14040 Florence Ct Dwelling Type: Single Family Address: 11741 Kearney Cc

Brighton, CO 80602-- No. of Bedrooms: 8 Thornton, CO 80233-

County: Adams Water Supply: Private Well

PERMIT INFORMATION: ON0037574 Permit Type: OWTS Construction Phase: Install - Construction

System Design:

System Designed By: Colorado Geoscience and Design Design Date: 7/3/2019

Design Number: 16-3134 Electrical Inspection Required? No

### **Associated Professionals**

Business Name: Colorado Geoscience & Design Inc OWTS - Engineer

Name: Ken-Zuo Wu NAWT Certification: PE 30452

PO Box 68 Phone: 303-688-2150

Franktown, CO 80116--

**OWTS - Permit Comments** 

Tuesday, August 06, 2019 4:34 PM - Jeff McCarron

Install the system as per Colorado Geoscience & Design, Inc. Design No 16-3134, revised on 7/3/19 with revised site plan on

8/5/19.

### FOR AN ON-SITE WASTE WATER TREATMENT SYSTEM

### **CONDITIONS FOR INSTALLATION**

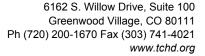
Installers must be licensed by Tri-County Health Department. No installation shall be covered or used until inspected, correction made if necessary, and approved or expressly authorized by Tri-County Health Department. The system installer must provide an record drawing before the system is covered.

### LIMITATIONS AND DISCLAIMER

A permit to **Install** shall expire 1 Year from the date of issuance unless extended to a fixed date upon request by the Applicant and approved by the Tri-County Health Department.

**PERMIT VALID FROM:** 8/6/2019 to 8/6/2020

TCHD 5003 Version 180222 Page 1 of 2





# Permit to Install An On-site Waste Water Treatment System

PROPERTY INFORMATION: OWNER INFORMATION: Terri Carlson

Address: 14040 Florence Ct Dwelling Type: Single Family Address: 11741 Kearney Cc

Brighton, CO 80602-- No. of Bedrooms: 8 Thornton, CO 80233-

County: Adams Water Supply: Private Well

PERMIT INFORMATION: ON0037574 Permit Type: OWTS Construction Phase: Install - Construction

Jeff Mc Com

Jeff McCarron 08/06/2019

TCHD 5003 Version 180222 Page 2 of 2



500 Cooperative Way Brighton CO 80603-8728

www.unitedpower.com

Member Services 303-637-1300 Payments 866-999-4485 Report an Outage 303-637-1350

4 3194

TERRI L CARLSON EDWARD R CARLSON 14040 FLORENCE CT BRIGHTON CO 80602-7032

ել|Ուիմի|իուվլլՈլեմ|իլիկ|իլ|Ոլեմ||իվրդոենիեր|

Payment Due By **Total Due** \$345.96 11/16/2023 From Date To Date Billing Date Days 09/25/2023 10/25/2023 30 10/27/2023 Service 14040 FLORENCE CT Address RESIDENCE (METER PEDESTAL) Account # 19826700 District SOUTH Cycle 12

Small Change - Big Difference

When you round-up your monthly bill, that small change makes a big difference right here in your community. Check the box on this bill, or visit unitedpower.com to sign up.

Rate	Meter	Prev Rdg	Pres Rdg	Mult	kWh	Dmd
R1	1600749	59048	62079	1	3031	16.92
Dem Time	nand e/Date	09/29/202	3 12:45 PM			

### **ACTIVITY SINCE LAST BILL**

Previous Balance 442.13
Payment Received - Thank You -442.13
Balance Forward 0.00

**CURRENT BILLING DETAIL** 

 Energy Charge
 3,031 KWH @ 0.0995
 301.58

 Demand Charge
 16.920 KW @ 1.50
 25.38

 Fixed Charge
 19.00

 Current Month
 345.96

TOTAL DUE [PAID BY AUTO PAY ON 11/16/2023] 345.96

TERRI L CARLSON EDWARD R CARLSON 14040 FLORENCE CT BRIGHTON CO 80602-0000

Account # 19826700

Payment Due By 11/16/2023

Total Due **\$345.96** 

Amount Enclosed

PA

PAID BY AUTO PAY



Want your small change to give back? Round-up your bill to \$346.00 and check here to enroll in our Round-Up Assistance program.



Pay Your Bill Online
Visit www.unitedpower.com



Pay Your Bill By Phone Call 866-999-4485



Pay Your Bill By Mail
Return Stub with check payment

Please Make Checks Payable and Return to:

UNITED POWER
PO BOX 173703
DENVER CO 80217-3703

12

լիվիժութվիգոլինորհվրբնվիկոփՈնիոնՈւրկյոլ



### 

**Electric Usage Comparison** 

Licoti lo Gouge Gompanicon							
Electric kWh	Days	Total kWh	Avg kWh/Day	kWh Cost/Day			
<b>Current Month</b>	30	3031	101	\$11.53			
Last Month	31	3959	128	\$14.26			
One Year Ago	28	2893	103	\$11.86			

### **Temperature Comparison**

Avg Temp	57° F	Avg Temp Last Yr.	54° F
High Temp	88° F	High Temp Date	09/28/2023
Low Temp	29° F	Low Temp Date	10/15/2023



View detailed 15 minute energy consumption intervals and usage history through the Power Portal.

www.unitedpower.com/PowerPortal

# **Bill Payment Assistance**

For information or to see if you qualify for energy assistance for your winter home heating costs, contact LEAP at 1-866-HEATHELP (1-866-432-8435) or your county department of social services. Additional resources for assistance can be found at www.unitedpower.com/assistance.

...,

# Life Sustaining Equipment

Please tell us if you or a member of your household relies on life-sustaining medical devices that are dependent on electricity. We will flag your account accordingly. Protect your loved ones with a back-up plan for disasters or power outages. Learn more at www.unitedpower.com/medical-devices.

......

# Call 811 Before You Dig

Before you begin any digging project, always have underground utilities marked. Notify the Colorado Utility Notification Center at least 3 days before digging. To schedule locates call 811 or visit www.colorado811.org.

# ¿Necesitas ayuda en español?

Estamos disponibles para ayudarle. Llame al 303-637-1300 opción 9, o visite www.unitedpower.com/espanol.



### UNITED POWER, INC.

500 Cooperative Way Brighton, CO 80603

 Member Services
 303-637-1300

 Payments - 24 hrs/day
 866-999-4485

 Toll Free
 800-468-8809

# Report an Outage 303-637-1350

www.unitedpower.com/outage

For office locations, hours and more information:

www.unitedpower.com

# **Convenient Payment Options**



### **Online Account**

Make payments, report outages and enroll in Auto Pay and Paperless Billing at www.unitedpower.com.



### Mobile App

Download the free United Power mobile app to make payments and report outages on the go.



### Pay by Phone

Call 866-999-4485 to check account status and pay with a check or credit card (no fees) 24 hours a day.



### **Payment Kiosk**

Walk up and pay with cash, check or card. Locations and hours at www.unitedpower.com/payments.

# Other Ways to Pay

### Auto Pa

Have your bill automatically paid on your due date from the payment method of your choice.

### Paperless Billing

Go paper-free. Receive an email notification, not a statement in the mail. View and pay bills online.

### Pay As You Go - Prepaid Billing

Avoid deposits and late fees when you prepay for electricity. You choose how much and when to pay.

### Pay Now

No login or password? No problem. Make a quick payment on our website by check or credit card.

### MoneyGram

Make cash payments that post immediately to your account at over 40,000 MoneyGram locations.

### **Budget Billing**

Take the ups and downs out of your monthly budget and pay the same amount each month.

### **Custom Billing Period**

Choose a billing timeframe that is most convenient for you, and your budget.

# **8 Legal Description**

Subdivision: The Ridge at Riverdale

Building Address: 14040 Florence Ct, Brighton, CO

Occupancy Classification: R-3, U

Lot: 3 Block:3 Section: 22

### 9 Proof of Taxes Paid

- Tax Account Search
- <u>Shopping Cart</u>
- My Reports
- <u>Help</u>
- Treasurer Main Page
- Assessor Main Page
- Adams County Main Page
- Logout public

The amount of taxes due on this page are based on last year's property value assessments. For current year values visit the <u>Adams County Assessor's site.</u>

# Summary

Account Id R0166888
Parcel Number 0157122103005

Owners CARLSON EDWARD R AND

Address 11741 KEARNEY CIR

THORNTON, CO 80233-5211

Situs Address 14040 FLORENCE CT

Legal SUB:THE RIDGE AT RIVERDALE SUBDIVISION BLK:3 LOT:3

# **Inquiry**



Total Due \$0.00

### Value

Area Id		Mill Levy
290 - 290		103.1920000
	Actual	Assessed
RES IMPRV LAND - 1112	275,000	19,110
SINGLE FAMILY RES - 1212	1,126,277	78,280
<b>Total Value</b>	1,401,277	97,390
Taxes		\$10,049.86

### **DUE DATES:**

First Half Payment Due March 1 Second Half Payment Due June 15 OR Full Payment Due April 30

If paying or corresponding by mail, please use the following addresses:

PAYMENTS ARE TO BE MAILED TO: P.O. BOX 869 BRIGHTON, CO 80601-0869

CORRESPONDENCE IS TO BE MAILED TO: 4430 South Adams County Parkway, Suite C2436 Brighton, CO 80601

# 11 Certificate of Surface Development

We wil	l not be	doing any	additional	surface	develor	oment. tl	here wil	l be no	additions.

# CERTIFICATION OF NOTICE TO MINERAL ESTATE OWNERS

I/We,Edward and Terri	Carlson
(the "Applicant") by signi	ng below, hereby declare and certify as follows:
With respect to the proper Physical Address: _ Legal Description:	ty located at:  14040 Florence Ct, Brighton, CO 80602  Lot 3, Block 3, The Ridge at Riverdale Subdivision, County of Adams, State of Colorado
Parcel #(s):015	7122103005
(PLEASE CHECK ONE):	
before the ini to mineral est  I/We have set Clerk and Re	day of November, 20 23, which is not less than thirty days stial public hearing, notice of application for surface development was provided tate owners pursuant to section 24-65.5-103 of the Colorado Revised Statutes; or arched the records of the Adams County Tax Assessor and the Adams County corder for the above identified parcel and have found that no mineral estate stified therein.
Date: November 9, 2023	Applicant: Cighthouse on Florence  By: Edus and Coulson  Print Name: Edward Carlson  Address: 14040 Florence Ct  Brighton, CO 80602
STATE OF COLORADO	
Subscribed and swore  Ldward Ca  Witness my hand and  My Commission expires:	

A recorded copy of this Certification shall be submitted to the Adams County Community and Economic Development Department with all applicable land use applications.

Name and Address of Person Preparing Legal Description:

After Recording Return To: